TECHNICAL REPORT FOR THE BUNKER HILL MINE COEUR D'ALENE MINING DISTRICT SHOSHONE COUNTY, IDAHO, USA DATED: OCTOBER 15, 2020

> PREPARED FOR: BUNKER HILL MINING CORP.

> > BY

RESOURCE DEVELOPMENT ASSOCIATES INC.

Qualified Person Scott E. Wilson, C.P.G., SME Resource Development Associates, Inc. 10262 Willowbridge Way Highlands Ranch, CO 80126 303-717-3672

DATE AND SIGNATURE PAGE

Bunker Hill Mining Corp.: Technical Report for the Bunker Hill Mine, Coeur d'Alene Mining District, Shoshone County, Idaho, USA.

Technical Report Effective Date: September 29, 2020

Dated this 15th day of October, 2020

(signed/sealed) Scott E. Wilson Scott E. Wilson, SME-RM, CPG Geologist

AUTHOR CERTIFICATE

Scott E. Wilson

I, Scott E. Wilson, CPG, SME-RM, of Highlands Ranch, Colorado, as the author of the technical report entitled "Technical Report for the Bunker Hill Mine, Coeur d'Alene Mining District, Shoshone County, Idaho, USA" (the "Technical Report") with an effective date of September 29, 2020, prepared for Bunker Hill Mining Corp. (the "Issuer"), do hereby certify:

- 1. I am currently employed as President by Resource Development Associates, Inc., 10262 Willowbridge Way, Highlands Ranch, Colorado USA 80126.
- 2. I graduated with a Bachelor of Arts degree in Geology from the California State University, Sacramento in 1989.
- 3. I am a Certified Professional Geologist and member of the American Institute of Professional Geologists (CPG #10965) and a Registered Member (#4025107) of the Society for Mining, Metallurgy and Exploration, Inc.
- 4. I have been employed as both a geologist and a mining engineer continuously for a total of 31 years. My experience included resource estimation, mine planning, geological modeling, geostatistical evaluations, project development, and authorship of numerous technical reports and preliminary economic assessments of various projects throughout North America, South America and Europe. I have employed and mentored mining engineers and geologists continuously since 2003.
- 5. I have read the definition of "Qualified Person" set out in National Instrument 43-101 ("NI 43-101) and certify that by reason of my education, affiliation with a professional association (as defined in NI 43-101) and past relevant work experience, I fulfill the requirements to be a "Qualified Person" for the purposes of NI 43-101.
- 6. I have made several personal inspections of the Bunker Hill Project with the most recent visit September 24-26, 2020.
- 7. I am responsible for Sections 1 through 26 of the Technical Report.
- 8. I am independent of the Issuer as independence is described in Section 1.5 of NI 43-101.
- 9. Prior to being retained by the Issuer, I have not had prior involvement with the property that is the subject of the Technical Report.
- 10. I have read NI 43-101 and Form 43-101F1, and this Technical Report was prepared in compliance with NI 43-101.
- 11. As of the effective date of this Technical Report, to the best of my knowledge, information and belief, the portions of the Technical Report for which I am responsible contain all scientific and technical information that is required to be disclosed to make the portions of the Technical Report for which I am responsible not misleading.

Dated: October 15, 2020

(signed/sealed) Scott Wilson Scott E. Wilson, CPG, SME-RM

Table of Contents

DAT	E AND SIGNATURE PAGE	2
AUT	HOR CERTIFICATE	3
1	SUMMARY	7
2	INTRODUCTION	10
3	RELIANCE ON OTHER EXPERTS	11
4	PROPERTY DESCRIPTION AND LOCATION	12
5	ACCESSIBILITY, CLIMATE, LOCAL RESOURCES, INFRASTRUCTURE AND PHYSIOGRAPHY	60
6	HISTORY	61
7	GEOLOGICAL SETTING AND MINERALIZATION	67
8	DEPOSIT TYPES	83
9	EXPLORATION	84
10	DRILLING	87
11	SAMPLE PREPARATION, ANALYSIS AND SECURITY	96
12	DATA VERIFICATION	97
13	MINERAL PROCESSING AND METALLURGICAL TESTING	103
14	MINERAL RESOURCE ESTIMATES	104
15	MINERAL RESERVES	112
16	MINING METHODS	113
17	RECOVERY METHODS	114
18	PROJECT INFRASTRUCTURE	115
19	MARKET STUDIES AND CONTRACTS	116
20	ENVIRNMENTAL STUDIES, PERMITTING AND SOCIAL OR COMMUNITY IMPACT	117
21	CAPITAL AND OPERATING COSTS	118
22	ECONOMIC ANLYSIS	119
23	ADJACENT PROPERTIES	120
24	OTHER RELEVANT DATA AND INFORMATION	122
25	INTERPRETATIONS AND CONCLUSIONS	123
26	RECOMMENDATIONS	124

Tables

Table 1-1 Bunker Hill Mineral Resource Estimate– Mineralization Underground Accessible – Economic at Metal	Selling
Prices of \$23 Per Ounce Ag, \$1.00 Per Pound Zinc and \$0.80 Per Pound Lead. Resources Estimated at a 3.3	0% Zinc
Cutoff Grade. (Qualified Person: RDA, Scott Wilson, CPG; Effective September 29, 2020)	7
Table 1-2 Proposed Budget for Project Advancement	9
Table 4-1 Tax Parcels and Mineral Interests Included in the Lease	14
Table 4-2 Patented Mining Claims Included Under Mineral Guarantee	15
Table 6-1 Mine Production by Zone	63
Table 12-1 Chanel Sample Breakdown	102
Table 14-1 Bunker Hill Mine Inferred Mineral Resources at Zinc Selling Price of USD \$1.00 per Pound, Pb Selling	Price of
\$0.80 Per Pound and Silver Selling Price of \$23 Per Ounce (Effective date September 29, 2020)	104
Table 14-2Bunker Hill Mine Inferred PbAg Mineral Resource	111
Table 14-3 Bunker Hill Mine Inferred ZnAg Mineral Resource	111
Table 23-1 Crescent Silver Project Mineral Resource	121
Table 23-2 Sunshine Mine Mineral Resource Estimate	121
Table 26-1 Proposed Work Program to Advance Bunker Hill	124

Figures

Figure 4-1 Property Map of Bunker Hill Mine Patented Mining Claims	. 12
Figure 7-1 Stratigraphic section of Belt-Purcell Supergroup across northern Idaho and western Montana. Mineral	
deposits noted in red at stratigraphic position of host rocks (from Lyndon, 2007).	. 67
Figure 7-2 Geologic map of Shoshone County, clipped and centered on Coeur d'Alene Mining District, Bunker Hill Min	e
highlighted in red (IGS 2002).	. 68
Figure 7-3- (1 of 2) Diagrammatic sequence of large-scale events in the structural history of CDA District rocks	. 70
Figure 7-4 (2 of 2) Diagrammatic sequence of large-scale events in the structural history of CDA District rocks	. 72
Figure 7-5 Surface geology over Bunker Hill Mine. Cross-Section A-A' shown below in Fig. X10. (White and Juras 1976))73
Figure 7-6 Stratigraphic section of Revett formation in Bunker Hill area (White, 1976)	. 75
Figure 7-7 Geologic Map of Bunker Hill Mine 17 Level showing quartzite units and exploration drill holes	. 76
Figure 7-8 Isometric view of Vulcan 3D model of L-0 through U-5 Quartzite units, looking nearly down-plunge on the	
Tyler Ridge Flexure axial plane, shown as red lines offset by faults. Note post-fold offsets of stratigraphy along	
numerous faults, only Cate Fault i	. 77
Figure 7-9 Diagram of structural preparation of a quartzite bed from folding stresses (Juras and Duff, 2020)	. 78

Figure 7-10 Cross-section A-A' looking W-NW, not to scale, from surface geology map Fig. X5 (White and Juras 1976).
Darker orange is quartzite bed in Upper Revett Formation, legend on Fig. X5
Figure 7-11 Bunker Hill Mine workings with 3D vein models showing difference between Bluebird and Galena-Quartz
Vein systems and location of hybrid mineralized zones80
Figure 7-12 Plan view and cross-sectional diagram of formation of mineralized shoot along vein in quartzite unit where
rheologic contrast between argillite and quartzite causes refraction of vein surface (Juras, 1977)82
Figure 9-1 1500 ft thick cross-section along BH #2 Shaft, looking at 106 azm, -12 degrees. Mine levels and shafts are
black lines, thin dark orange shape between levels on left is 3D model of U-1 quartzite unit of Revett formation,
thick orange shape is M-3 siltite-argillite unit. Shapes built directly from original field mapping
Figure 9-2Isometric view of plan section through 3D lithology and Fault Models at BH 9 Level. View is looking 311 azm, -
21 dip, with 100' window on either side of stratigraphy map at 2405' elevation
Figure 9-3 Cross-section through Vulcan 3D models along planned drill hole trace showing expected downhole depths
of projected geologic features. Historic Sierra Nevada Mine levels in black center right
Figure 10-1 Comparison of Historic Pulp Ag Values to Re-Assayed Values94
Figure 10-2 Comparison of Historic Pulp Pb Values to Re-Assayed Values95
Figure 10-3Comparison of Historic Pulp Zn Values to Re-Assayed Values95
Figure 12-1 Rib sample collected from the 082-25-80 sublevel99
Figure 12-2 Back Sample collected from the 082-25-80 sublevel99
Figure 12-3 Sample locations on the 070-25-07 sublevel using geo-referenced AutoCAD files
Figure 12-4 Sample locations on the 082-25-80 sublevel using geo-referenced AutoCAD files
Figure 12-5 Sample locations on the 084-25-72 sublevel using geo-referenced AutoCAD files
Figure 14-1Mineralization calculation for the 090-25-22 resource block
Figure 14-2 Calculation of tonnages106
Figure 14-3 Excerpt from The Bunker Hill Company Stope Sampling Procedure107
Figure 14-4. Block 090-25-80 Historic Zn Sample Locations. Note difference in orientations of workings compared to
sample locations. Part of the digitization process will rectify and geofence all X, Y, Z data going forward

1 SUMMARY

This technical report entitled "Technical Report for the Bunker Hill Mine, Coeur d'Alene Mining District, Shoshone County, Idaho, USA" written by Scott E. Wilson, CPG, SME-RM (the "Author") with an effective date of September 29, 2020 and dated October 15, 2020 (the "Technical Report") summarizes technical information gathered on the Bunker Hill property ("Bunker" or "Bunker Hill" or "Project" or "Property" or "Bunker Hill Property") for Bunker Hill Mining Corp. ("BNKR" or the "Company").

BNKR retained the services of Scott Wilson of Resource Development Associates Inc. ("RDA") to recommend work programs that would allow the Company to publicly disclose Mineral Resource Estimates for the Bunker Hill mine (the "Bunker Hill Mine" or "Mine"). Bunker has maintained an Historic Reserve Estimate since the mine ceased operations in 1991. Reserve estimates were calculated and updated for over 100 years of mine production. These estimates were calculated with a high degree of professionalism and with methodologies that were considered accurate and acceptable within proper engineering principles of the time. RDA recommended a comprehensive plan of drilling and channel sample collection to verify the accuracy of the historic reserve. The nearly \$4M Phase 1 verification program resulted in the establishment of 29 diamond core drillholes and the collection of 753 channel samples which verified the occurrence of mineralization of 1,000 vertical feet of the historic reserve estimates.

The Author has reviewed supporting documentation including the date of the historical reserve estimate and the reliability of the estimate. The key assumptions, parameters and methods used to prepare the historic reserve estimates have been reviewed, verified and are understood. The Historical Estimate used categories other than those referenced in NI 43-101 Standards of Disclosure for Mineral Projects, May 9, 2016, which are disclosed in this Technical Report. There are no more recent mineral resource estimates available. The Author has done sufficient work to classify the verifiable portion of the historical estimate as current mineral resources. The historic estimate is not being treated as the current mineral resource.

This Technical Report references the historic reserves for the Bunker Hill Mine. The Author cautions the reader that there are no Mineral Reserves at Bunker as of the date of this Technical Report. Bunker now hosts Inferred Mineral Resources only. Mineral Resources are not Mineral Reserves and do not have demonstrated economic viability. There is no certainty that all or any part of the Mineral Resources will be converted into Mineral Reserves.

1.1 **RESOURCE ESTIMATES**

The basis for the Mineral Resource estimates is the verifiable portion of the 1991 Bunker Hill historic reserve calculation. Estimates are based on calculation forms and detailed vertical long sections for the entire mineral deposit. Estimates of mineralization were reviewed and prepared by RDA. The current Technical Report converts historic reserve estimates to Inferred Mineral Resource estimates.

Inferred Mineral Resources	Tonnes (x1,000)	Pb %	Pb Lbs. (x1,000)	Ag Oz/Ton	Ag Ounces (x1,000)	Zn %	Zn Lbs. (x1,000)
PbAg Inferred Mineral Resources	1,050	7.56	158,815	4.28	4,497	1.50	31,419
ZnAg Inferred Mineral Resources	7,801	1.61	250,740	0.86	6,743	5.44	848,259
Bunker Hill Total Inferred Mineral Resources	8,851	2.31	409,555	1.27	11,240	4.97	879,678

Table 1-1 Bunker Hill Mineral Resource Estimate– Mineralization Underground Accessible – Economic at Metal Selling Prices of \$23 Per Ounce Ag, \$1.00 Per Pound Zinc and \$0.80 Per Pound Lead. Resources Estimated at a 3.30% Zinc Cutoff Grade. (Qualified Person: RDA, Scott Wilson, CPG; Effective September 29, 2020)

Mineral Resources are not Mineral Reserves and do not have demonstrated economic viability. There is no certainty that all or any part of the Mineral Resources will be converted into Mineral Reserves.

1.2 PROPERTY DESCRIPTIONS AND OWNERSHIP

Bunker Hill Mine is located in the cities of Kellogg and Wardner of Shoshone County, Idaho. The mine is currently owned by Placer Mining Corporation ("PMC"). On August 17, 2017, BNKR and PMC, entered into a two-year Mining Lease with Option to Purchase (together, the "Lease"). The Lease became effective on December 1, 2017. The lease provides that BNKR will operate the Bunker Hill Mine and make certain improvements on the Mine along with making monthly \$60,000 payments to PMC over the term of the lease.

On October 22, 2019, BNKR and the current owner signed an amendment to its Lease for the Bunker Hill Mine. Under the new amended agreement, the lease period has been extended for an additional period of nine months through August 1, 2020. Additionally, the Lease has been amended providing for a purchase price of US\$11,000,000 for 100% of the marketable assets of the Bunker Hill Mine consisting of US\$6,200,000 in cash and US\$4,800,000 in shares of the Company. US\$300,000 has been paid already, which leaves the outstanding amount as US\$5,900,000 in cash and US\$4,800,000 in shares.

In August 2020, this Lease was extended until August 1, 2022. Pursuant to the Lease, BNKR has the exclusive right to purchase the Bunker Hill Mine during the lease term upon notice to PMC and the United States ("U.S.").

1.3 GEOLOGY AND MINERALIZATION

The Northern Idaho Panhandle Region in which the Bunker Hill Property is located is underlain by the Middle Proterozoicaged Belt-Purcell Supergroup of fine-grained, dominantly siliciclastic sedimentary rocks which extends from western Montana (locally named the Belt Supergroup) to southern British Columbia (Locally named the Purcell Supergroup) and is collectively over 23,000 feet in total stratigraphic thickness.

Mineralization at the Bunker Hill Mine is hosted almost exclusively in the Upper Revett formation of the Ravalli Group, a part of the Belt Supergroup of Middle Proterozoic-aged, fine grained sediments. Geologic mapping and interpretation progressed by leaps and bounds following the recognition of a predictable stratigraphic section at the Bunker Hill Mine, and enabled the measurement of specific offsets across major faults, discussed in the following section. From an exploration and mining perspective, there were two critical conclusions from this research: all significant mineralized shoots are hosted in quartzite units where they are cut by vein structures, and the location of the quartzite units can be projected up and down section, and across fault offsets, to targets extensions and offsets of known mineralized shoots and veins.

Mineralization at Bunker Hill falls in four categories, described below from oldest to youngest events:

Bluebird Veins (BB): W--NW striking, SW-dipping (Fig. 7-11), variable ratio of sphalerite-pyrite-siderite mineralization. Thick, tabular cores with gradational margins bleeding out along bedding and fractures. Detailed description in Section 7.2.2.

Stringer/Disseminated Zones: Disseminated, fracture controlled and bedding controlled blebs and stringer mineralization associated with Bluebird Structures, commonly as halos to vein-like bodies or as isolated areas where brecciated quartizte beds are intersected by the W-NW structure and fold fabrics.

Galena-Quartz Veins (GQ): E to NE striking, S to SE dipping (Fig. 7-11), quartz-argentiferous galena +/- siderite-sphalerite-chalcopyrite-tertahedrite veins, sinuous-planar with sharp margins, cross-cut Bluebird Veins. Detailed description in Section 7.2.2.

Hybrid Zones: Formed at intersections where GQ veins cut BB veins (Fig. 7-11), with open space deposition of sulfides and quartz in the vein refraction in quartzite beds, and replacement of siderite in the BB vein structure by argentiferous galena from the GQ Vein.

1.4 CURRENT EXPLORATION AND DEVELOPMENT

BNKR has a rare exploration opportunity available at the Mine and has embarked on a new path to fully maximize the potential. A treasure trove of geologic and production data has been organized and preserved in good condition in the mine office since the shutdown of major mine operations in the early 1980s. This data represents 70+ years of proper scientific data and sample collection, with high standards of accuracy and precision that were generally at or above industry standards at the time.

The Company saw the wealth of information that was available but not readily usable, and embarked on a scanning and digitizing program. From this they were able to build a 3D digital model of the mine workings and 3D surfaces and solids of important geologic features. To add to this, all of the historic drill core lithology logs and assay data (>2900 holes) was entered into a database and imported with the other data into Maptek Vulcan 3D software.

Exploration drilling at the Property is focused on the confirmation of silver rich mineralization and wide intercepts of bluebird veins near the Homestake tunnel.

1.5 CONCLUSIONS

BNKR has invested considerable effort and investment in the advancement of the Project through drilling, tunnel refurbishment, technical evaluations, internally and with the assistance of reputable consulting firms. RDA is of the opinion

that the current Mineral Resources at Bunker Hill are sufficient to warrant continued planning and effort to explore, permit and develop the Project, and that it supports the conclusions herein.

RDA is of the opinion that the production of over 160 million ounces of silver should be investigated with vigorous exploration programs. While base metals are a very important component of the Project, the recent selling prices of silver demand attention. The confirmation drilling program identified intercepts of 10 to 20 ounces per ton of sliver. The J vein and Francis stopes hosted high grade silver mineralization. The near surface historic Caledonia and Sierra Nevada Mines were bonanza grade silver producers in the past. These and other known occurrences of silver must be followed up upon to determine that economic silver occurrences exist on the Bunker Hill Property land package.

1.6 **RECOMMENDATIONS**

Exploration programs should focus on the definition of silver resources. Silver resources that have the reasonable prospects of eventual economic extraction have been identified within the current mineral resource estimate. Significant silver mineralization encountered through exploration and past production suggests that these zones should be given as much weight as past Pb and Zn exploration and resource definition programs.

There is sparse information available on the metallurgical characteristic of mineralization at the project. Obviously, historic production from two smelters suggests that metallurgy was understood or even assumed. Modern projects must understand metallurgy in order to begin the process of economic evaluations for the project. Metallurgical samples need to be collected for bluebird mineralization and quartz-galena mineralization as a starting point.

Digitization of nearly 100 years of paper maps is in progress and should be completed. In addition to unlocking the understanding of the geometry of the mineral deposit much of the information describes the mined-out portion of the Project. This will be critical for future mineral resource estimates as mined out voids need to be accounted for.

Compile the mineral resource from paper calculation into modern general mining packages such as Vulcan. The Company should demonstrate that mineral resources can be estimated using geology, variography, drilling and composite statistics and other generally accepted modern mineral estimation methodologies.

The projected costs for the next phase of this program are outlined in Table 1-2.

Table 1-2 Proposed Budget for Project Advancement

Activity	Amount
Drilling Program focusing on Silver (includes labor and assaying)	\$2.10M
Metallurgical definition characteristics of Bluebird and Quartz-Galena Mineralization	\$0.20M
Digital compilation of historical information	\$0.75M
Environmental Studies as part of care and maintenance	\$0.80M
Rehabilitation and Infrastructure Improvements in Support of Drilling	\$1.30M
Total	\$5.15M

2 INTRODUCTION

2.1 TERMS OF REFERENCE

BNKR retained RDA to complete an independent NI 43-101 Technical Report for Bunker Hill Property located in the Coeur D'Alene Mining District, Shoshone County, Idaho. BNKR has acquired rights to title and to purchase the Property from its current owners, PMC.

The Bunker Hill Mine is a well-developed underground mining operation that ceased production in 1991. At cessation of mining, the Project contained Historic Reserve Estimates as defined by NI 43-101. BNKR is implementing a plan to convert the Historic Reserve Estimates to Mineral Resources and eventually bring the brownfields Project back into production as a competitive mining operation in the Coeur d'Alene Mining District. No modern exploration has taken place on the Property since 1991.

The Project is located adjacent and directly south of the town of Kellogg Idaho. Mineralization at the Project is related to a large deposit of anomalous Lead, Zinc and Silver mineralization. Silver, lead and zinc were discovered at the Project in 1885. Production records kept annually from 1887 through 1991 show that the mine produced 35.78 million tons of mineralized material with head grades averaging grades of 4.52 opt Ag, 8.76% Pb and 3.67% Zn, containing 161.72 million ounces of Ag, 3.13 million tons of Pb and 1.31 million tons of Zn.

The Author has worked closely with the Company to follow the CIM Estimation of Mineral Resources and Mineral Reserves Best Practice Guidelines, November 29, 2019 and the CIM Mineral Exploration Best Practice Guidelines, November 23, 2018 with respect to the implementation and execution of the collection of scientific data for the Property.

This Technical Report was prepared by RDA, at the request of Mr. Sam Ash, President and CEO of BNKR, a public company trading on the Canadian Securities Exchange (CSE: BNKR) with its corporate office at 401 Bay Street Suite 2702 Toronto, Ontario M5H 2Y4.

Mr. Scott E. Wilson, (CPG #10965, SME 4025107RM), an independent qualified person under the terms of NI 43-101, has conducted several site visits of the Property with the most recent visit September 24-26, 2020. The most recent site visit was to review the progress on the RDA recommended drilling and channel sampling program. These drilling and sampling campaigns were required by RDA in order to determine if a portion of the Bunker Hill Historic Reserve Estimate could be considered as current Mineral Resources.

The present Technical Report is prepared in accordance with the requirements of NI 43-101, including NI 43-101F1, the Form and NI 43-101CP, the Companion Policy.

All dollar amounts in this document are United States dollars unless otherwise noted.

2.2 SOURCES OF INFORMATION

This Technical Report is based, in part, on internal company technical reports, and maps, published government reports, company letters, memoranda, public disclosure and public information as listed in the References at the conclusion of this Technical Report. This Technical Report is supplemented by published and available reports provided by the United States Geological Survey ("USGS"), the Idaho Geological Survey, United States Bureau of Land Management and the United States Public Land Survey.

3 RELIANCE ON OTHER EXPERTS

With respect to land issues leases and information, the Author of this Technical Report has relied upon the Title Opinion of Lyons O'Dowd Law Firm dated August 12, 2020 as well as written and verbal communication with BNKR.

No other experts were relied upon in the preparation of this Technical Report.

4 PROPERTY DESCRIPTION AND LOCATION

Bunker Hill Mine is located in the cities of Kellogg and Wardner of Shoshone County, Idaho. The Mine is currently owned by PMC. On August 17, 2017, BNKR and PMC, entered into a two-year Lease. The Lease became effective on December 1, 2017. The lease provides that BNKR will operate the Bunker Hill Mine and make certain improvements on the Mine along with making monthly \$60,000 payments to PMC over the term of the lease.

On October 22, 2019, BNKR and the current owner signed an amendment to its Lease for the Bunker Hill Mine. Under the new amended agreement, the lease period has been extended for an additional period of nine months through August 1, 2020. Additionally, the Lease has been amended providing for a purchase price of US\$11,000,000 for 100% of the marketable assets of the Bunker Hill Mine consisting of US\$6,200,000 in cash and US\$4,800,000 in shares of the Company. US\$300,000 has been paid already, which leaves the outstanding amount as US\$5,900,000 in cash and US\$4,800,000 in shares.

In August 2020, this Lease was extended until August 1, 2022. Pursuant to the Lease, BNKR has the exclusive right to purchase the Bunker Hill Mine during the lease term upon notice to PMC and the United States. On October 14, 2020 PMC confirmed in writing that BNKR has made all monthly \$60,000 payments due under this lease to date.

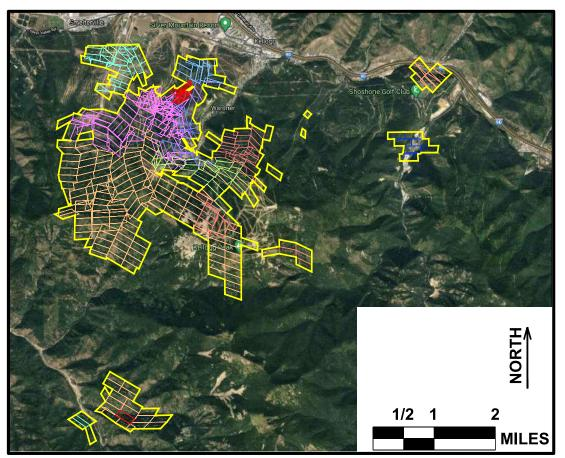


Figure 4-1 Property Map of Bunker Hill Mine Patented Mining Claims

4.1 BUNKER HILL HISTORY

From its early days in the 1890s and through two World Wars, the Bunker Hill Company ("BMC") operated as an independent and well-known mining and smelting company. BMC was listed on the New York Stock Exchange. On June 1, 1968, Bunker Hill became a wholly owned subsidiary of Gulf Resources & Chemical Corp.

Growing public concern with the environment in the 1970s compelled Bunker Hill to spend large sums on plant improvements in order to comply with newly enacted federal air and water pollution laws. The Company also made major efforts to reclaim surrounding hillsides which had been impacted by the effects of decades of airborne smelter effluents and timbering for mining purposes.

Ultimately the combination of high costs of environmental compliance and declines in metal prices in the early 1980s led to the decision by Gulf Resources in August 1981 to cease operations at Bunker Hill and to sell the mine. In 1982, the company was sold to the Bunker Limited Partnership ("BLP"). The principal owners of BLP were Harry Magnuson, Duane Hagadone, Jack Kendrick and Simplot Development Corporation. Simplot Development Corporation sold its share of the partnership in 1987.

The mine was reopened from 1988 to 1990 by BLP during which time exploration, resource definition, mine development and small-scale production occurred. A decline in metals prices in the early 1990s led BLP to close the mine in January of 1991. Shortly thereafter BLP filed for bankruptcy.

On May 1, 1992, the Bunker Hill Mine was sold to PMC. The sale related to Bunker Hill Mine only. Pintlar, Inc., a subsidiary of Gulf Resources & Chemical Corporation, remained responsible for the environmental cleanup of the portion of the Bunker Hill Superfund Site related to the smelter site. Title to all patented mining claims included in the transaction was transferred from Bunker Hill Mining Corp. (U.S.) Inc. by Warranty Deed in 1992. The sale of the property was properly approved of by the U.S. Trustee and U.S. Bankruptcy Court.

4.1.1 BUNKER HILL AREA AND LOCATION

BNKR's Lease with PMC includes a mix patented mining claims and ownership of surface parcels. The transaction also includes certain parcels of fee property which includes mineral and surface rights but are not patented mining claims. Mining claims and fee properties are located in Townships 47, 48 North, Range 2 East, Townships 47, 48 North, Range 3 East, Boise Meridian, Shoshone County, Idaho. The patented mining claims described by Figure 4-1, above, cover an area of 5,802.132 acres. The Lease covers all claims that lie within the tax parcels and fee parcels listed in Table 4-2.

Parcel Type	Tax Parcel Number
Tax Parcel	D0000-002-0300
Tax Parcel	D0000-002-0550
Tax Parcel	D-0000-002-0700
Tax Parcel	D-0000-002-0975
Tax Parcel	D0000-002-1400
Tax Parcel	D-0000-002-1500
Tax Parcel	D-0000-002-1900
Tax Parcel	D-0000-002-2100
Tax Parcel	D-0000-002-4725
Tax Parcel	D-0000-002-4800
Tax Parcel	D-0000-002-7300
Tax Parcel	48N02E3675
Tax Parcel	49N02E341900
Tax Parcel	49N02E345000
Fax Parcel	48N03E106700
Fax Parcel	D-0000-006-3960
Vineral Interest	MC0140
Vineral Interest	MC0167
Vineral Interest	MC0268
Vineral Interest	MC0269
Mineral Interest	MC0346
Mineral Interest	MC0347
Vineral Interest	MC0348
Mineral Interest	MC0349
Vineral Interest	MC0350
Mineral Interest	MC0351
Vineral Interest	MC0352
Mineral Interest	MC0466
Vineral Interest	MC0467
Mineral Interest	MC0498
Mineral Interest	MC0500
Vineral Interest	MC0501
Mineral Interest	MC0528
Mineral Interest	MC0530
Mineral Interest	MC0531
Mineral Interest	F0000020900

Table 4-1 Tax Parcels and Mineral Interests Included in the Lease

Patented mining claims are listed in Table 4-2, below. There are 406 patented mineral claims included in BNKR's Mineral Guarantee (see section 1.1.2). Several additional patented mineral claims are included in the Lease. BNKR has engaged the process with PMC to ensure that the title company includes these claims in the mineral guarantee in the near future.

Table 4-2 Patented Mining	Claims Included Under Mineral Guarantee

1 1 2 E 3 L 4 S 5 V 6 C 7 J 8 L	Claim Name Tyler Emma Last Chance Sierra Nevada Viola Oakland	M.S. # 546 550 551 554	Section 12 12 12 12	Township 48 North 48 North	2 East
2 E 3 L 4 S 5 \ 6 C 7 J 8 L	Emma Last Chance Sierra Nevada Viola	550 551	12		
2 E 3 L 4 S 5 \ 6 C 7 J 8 L	Emma Last Chance Sierra Nevada Viola	550 551	12		
3 L 4 S 5 V 6 C 7 J 8 L	Last Chance Sierra Nevada Viola	551		48 North	
4 S 5 N 6 C 7 J 8 L	Sierra Nevada Viola		17		2 East
5 \ 6 (7 J 8 L	Viola	554		48 North	2 East
6 (7 J 8 L			12	48 North	2 East
7 J 8 L	Oakland	562	12	48 North	2 East
8 L		569	11	48 North	2 East
-	Jackass	586	13	48 North	2 East
9 9	Lackawana	614	13	48 North	2 East
	Skookum	615	12	48 North	2 East
10 F	Rolling Stone	619	18	48 North	3 East
11 F	Fairview	621	18	48 North	3 East
12 5	San Carlos	750	12	48 North	2 East
13 (Ontario Fraction	755	11	48 North	2 East
14 5	Sold Again Fraction	933	12	48 North	2 East
15 F	Republican Fraction	959	12	48 North	2 East
16 A	Apex	1041	11	48 North	2 East
17 F	Rambler	1041	11	48 North	2 East
18 1	Тір Тор	1041	11	48 North	2 East
19 E	Butte	1220	11	48 North	2 East
20 0	Cariboo	1220	11	48 North	2 East
21 (Good Luck	1220	11	48 North	2 East
22 J	Jersey Fraction	1220	12	48 North	2 East
23 L	Lilly May	1220	12	48 North	2 East
24 🛚	Mabundaland	1227	13	48 North	2 East
25 N	Mashonaland	1227	13	48 North	2 East
26	Mattabelaland	1227	13	48 North	2 East
27 5	Stopping	1227	13	48 North	2 East
28 2	Zululand	1227	13	48 North	2 East
29 A	Alla	1228	13	48 North	2 East
30 E	Bonanza Fraction	1228	13	48 North	2 East
31 E	East	1228	13	48 North	2 East
32 I	Ironhill	1228	13	48 North	2 East
33 L	Lacrosse	1228	13	48 North	2 East
34 1	Miners Delight	1228	13	48 North	2 East
	No Name	1228	13	48 North	2 East
	Ollie McMillin	1228	13	48 North	2 East
	Schofield	1228	13	48 North	2 East
	Sullivan Extension	1228	13	48 North	2 East
	Summit	1228	13	48 North	2 East
	Allie	1229	13	48 North	2 East
	Blue Bird	1229	13	48 North	2 East
	Bought Again	1229	13	48 North	2 East
	Josie	1229	13	48 North	2 East
	Maple	1229	13	48 North	2 East

45	LO1 Technical Report			· - · · ·	Page 16
	Claim Name	M.S. #	Section	Township	Range
45	Offset	1229	13	48 North	2 East
46	Rookery	1229	13	48 North	2 East
47	Susie	1229	13	48 North	2 East
48	Likely	1298	12	48 North	2 East
49	Hornet	1325	12	48 North	2 East
50	King	1325	12	48 North	2 East
51	Sampson	1328	12	48 North	2 East
52	Comstock	1345	18	48 North	3 East
53	Daisy	1345	18	48 North	3 East
54	Dandy	1345	18	48 North	3 East
55	Jessie	1345	18	48 North	3 East
56	Julia	1345	18	48 North	3 East
57	Justice	1345	18	48 North	3 East
58	Ophir	1345	18	48 North	3 East
59	Walla Walla	1345	18	48 North	3 East
60	Lucky Chance	1349	18	48 North	3 East
61	Excelsior	1356	11	48 North	2 East
62	No. 1	1357	11	48 North	2 East
63	No. 2	1357	11	48 North	2 East
64	No. 3	1357	11	48 North	2 East
65	No. 4	1357	11	48 North	2 East
66	Reeves	1412	2	48 North	2 East
67	Packard	1413	2	48 North	2 East
68	Quaker	1414	2	48 North	2 East
69	Carter	1466	14	48 North	2 East
70	Сохеу	1466	14	48 North	2 East
71	Deadwood	1466	11	48 North	2 East
72	Debs	1466	11	48 North	2 East
73	Hamilton	1466	14	48 North	2 East
74	Hard Cash	1466	11	48 North	2 East
75	Nevada	1466	14	48 North	2 East
76	Arizona	1488	12	48 North	2 East
77	Danish	1503	2	48 North	2 East
78	Wheelbarrow	1526	12	48 North	2 East
79	New Era	1527	12	48 North	2 East
80	Hamilton Fraction	1619	11	48 North	2 East
81	Berniece	1620	14	48 North	2 East
82	Mountain King	1620	14	48 North	2 East
83	Mountain Queen	1620	14	48 North	2 East
84	Southern Beauty	1620	14	48 North	2 East
85	Waverly	1620	14	48 North	2 East
86	Alfred	1628	2	48 North	2 East
87	Maggie	1628	2	48 North	2 East
88	Good Enough	1628	2	48 North	2 East
89	Princess	1633	11	48 North	2 East
<u>90</u>	Royal Knight	1639	11	48 North	2 East
90 91	Silver King	1639	11	48 North	2 East

NI 43-101	Technical Report				Page 17
C	laim Name	M.S. #	Section	Township	Range
92 P	hillippine	1663	2	48 North	2 East
93 H	arrison	1664	11	48 North	2 East
94 N	1cClelland	1681	11	48 North	2 East
95 90	6	1715	11	48 North	2 East
96 Ly	ydia Fraction	1723	2	48 North	2 East
97 IV	1abel	1723	2	48 North	2 East
98 IV	1anila	1723	2	48 North	2 East
99 O).К.	1723	2	48 North	2 East
100 O	.K. Western	1723	2	48 North	2 East
101 Su	unny	1723	2	48 North	2 East
102 W	/hipoorwill	1723	2	48 North	2 East
103 St	temwinder	1830	12	48 North	2 East
104 U	tah	1882	12	48 North	2 East
105 B	utternut	1916	13	48 North	2 East
106 H	omestake	1916	13	48 North	2 East
107 W	Villiam Lambert Fraction	1945	2	48 North	2 East
	verlap	2052	12	48 North	2 East
	ee	2072	12	48 North	2 East
110 C	ombination	2072	12	48 North	2 East
	awk	2072	12	48 North	2 East
	laho	2072	12	48 North	2 East
	owa	2072	12	48 North	2 East
	regon	2072	12	48 North	2 East
	corpion Fraction	2072	12	48 North	2 East
	Vashington	2072	12	48 North	2 East
117 8	-	2072	15	48 North	2 East
	owa No. 2	2077	15	48 North	2 East
	-10	2077	15	48 North	2 East
	-11	2077	15	48 North	2 East
	-12	2077	15	48 North	2 East
	-13	2077	15	48 North	2 East
	-16	2077	13	48 North	2 East
	-17	2077	14	48 North	2 East
	-17 -18	2077	15	48 North	2 East
	-18	2077	15	48 North	2 East
	-20	2077	15	48 North	2 East
	-21	2077	14	48 North	2 East
	-22	2077	14	48 North	2 East
	-23	2077	15	48 North	2 East
	-28	2077	15	48 North	2 East
	-29	2077	15	48 North	2 East
	-30	2077	14	48 North	2 East
	-31	2077	14	48 North	2 East
	-32	2077	22	48 North	2 East
	-39	2077	15	48 North	2 East
	1innesota	2077	15	48 North	2 East
138 N	1issouri No. 2	2077	15	48 North	2 East

VI 43-1	101 Technical Report			<u>т</u>	Page 18
	Claim Name	M.S. #	Section	Township	Range
139	91	2077	15	48 North	2 East
140	92	2077	15	48 North	2 East
141	Chain	2078	12	48 North	2 East
142	K-1	2080	14	48 North	2 East
143	К-2	2080	14	48 North	2 East
144	К-З	2080	14	48 North	2 East
145	K-4	2080	14	48 North	2 East
146	К-5	2080	14	48 North	2 East
147	К-6	2080	14	48 North	2 East
148	K-7	2080	14	48 North	2 East
149	K-8	2080	14	48 North	2 East
150	К-9	2080	14	48 North	2 East
151	K-14	2080	14	48 North	2 East
152	K-15	2080	14	48 North	2 East
153	K-24	2080	14	48 North	2 East
154	K-25	2080	14	48 North	2 East
155	K-26	2080	14	48 North	2 East
156	K-27	2080	14	48 North	2 East
157	K-33	2080	23	48 North	2 East
158	К-34	2080	23	48 North	2 East
159	K-35	2080	23	48 North	2 East
160	K-36	2080	23	48 North	2 East
161	K-37	2080	23	48 North	2 East
162	K-38	2080	23	48 North	2 East
163	Kansas	2080	14	48 North	2 East
164	Missouri	2080	14	48 North	2 East
165	Texas	2080	14	48 North	2 East
166	Bear	2081	13	48 North	2 East
167	Black	2081	13	48 North	2 East
168	Brown	2081	13	48 North	2 East
169	Dewey	2081	13	48 North	2 East
170	lto	2081	13	48 North	2 East
170	Oyama	2081	13	48 North	2 East
171	S-9	2081	13	48 North	2 East 2 East
172	S-10	2081	13	48 North	2 East 2 East
		2081	13	48 North 48 North	2 East 2 East
174	Sampson Sarnia	2081	13	48 North 48 North	
175					2 East
176	Star	2081 2186	13	48 North	2 East
177	Sims			48 North	2 East
178	Lincoln	2187	12	48 North	2 East
179	Brooklyn	2201	10	48 North	2 East
180	New Jersey	2201	10	48 North	2 East
181	Schute Fraction	2201	10	48 North	2 East
182	Cheyenne	2249	12	48 North	2 East
183	Buckeye	2250	13	48 North	2 East
184	Timothy Fraction	2274	18	48 North	3 East
185	Evening Star	2274	15	48 North	3 East

	Hill Mining Corp. 01 Technical Report				Page 19	
	Claim Name	M.S. #	Section	Township	Range	
186	Evening Star Fraction	2274	15	48 North	3 East	
187	Maryland	2274	15	48 North	3 East	
188	Monmouth	2274	15	48 North	3 East	
189	Oregon	2274	15	48 North	3 East	
190	Oregon No. 2	2274	15	48 North	3 East	
191	Silver Chord	2274	15	48 North	3 East	
192	Confidence	2328	12	48 North	2 East	
193	Flagstaff	2328	12	48 North	2 East	
194	Norman	2368	11	48 North	2 East	
195	Grant	2369	11	48 North	2 East	
196	Cypress	2429	12	48 North	2 East	
197	Hickory	2432	13	48 North	2 East	
198	Spruce Fraction	2432	13	48 North	2 East	
199	Helen Marr	2452	12	48 North	2 East	
200	Hemlock	2452	13	48 North	2 East	
201	Band	2507	2	48 North	2 East	
202	Spokane	2509	12	48 North	2 East	
203	Heart	2511	12	48 North	2 East	
204	Jack	2511	12	48 North	2 East	
205	Кеу	2511	12	48 North	2 East	
206	Queen	2511	12	48 North	2 East	
207	Teddy	2511	12	48 North	2 East	
208	Ace	2583	12	48 North	2 East	
209	Club	2583	12	48 North	2 East	
210	Diamond	2583	12	48 North	2 East	
211	Nellie	2583	11	48 North	2 East	
212	Roman	2583	11	48 North	2 East	
213	Spade	2583	12	48 North	2 East	
214	Brady	2584	12	48 North	2 East	
215	A	2587	24	48 North	2 East	
216	В	2587	24	48 North	2 East	
217	С	2587	24	48 North	2 East	
218	D	2587	24	48 North	2 East	
219	E	2587	24	48 North	2 East	
220	F	2587	24	48 North	2 East	
221	Drew	2587	13	48 North	2 East	
222	Edna	2587	13	48 North	2 East	
223	Emily Grace	2587	13	48 North	2 East	
224	Foster	2587	13	48 North	2 East	
225	К-40	2587	24	48 North	2 East	
226	Lilly May	2587	12	48 North	2 East	
227	Medium	2587	13	48 North	2 East	
228	Missing Link	2587	24	48 North	2 East	
229	No. 1	2587	24	48 North	2 East	
230	No. 2	2587	24	48 North	2 East	
231	Peak	2587	24	48 North	2 East	
232	Penfiled	2587	13	48 North	2 East	

-	1 Technical Report	1			Page 20
_	Claim Name	M.S. #	Section	Township	Range
233	Silver	2587	13	48 North	2 East
234	Snowline	2587	25	48 North	2 East
235	Yreka No. 10	2587	19	48 North	3 East
236	Yreka No. 11	2587	19	48 North	3 East
237	Yreka No. 12	2587	30	48 North	3 East
238	Yreka No. 13	2587	30	48 North	3 East
239	Yreka No. 14	2587	30	48 North	3 East
240	Yreka No. 15	2587	30	48 North	3 East
241	Yreka No. 16	2587	30	48 North	3 East
242	Yreka No. 17	2587	30	48 North	3 East
243	Yreka No. 18	2587	30	48 North	3 East
244	Yreka No. 19	2587	30	48 North	3 East
245	Yreka No. 20	2587	30	48 North	3 East
246	Yreka No. 21	2587	30	48 North	3 East
247	Yreka No. 22	2587	24	48 North	2 East
248	Yreka No. 23	2587	19	48 North	3 East
249	Yreka No. 24	2587	19	48 North	3 East
250	Yreka No. 25	2587	24	48 North	2 East
251	Yreka No. 26	2587	19	48 North	3 East
252	Boer	2599	12	48 North	2 East
	Grant	2599	12	48 North	2 East
	Asset	2611	12	48 North	2 East
	Childs	2611	12	48 North	2 East
	Eli	2611	18	48 North	3 East
	Evans	2611	12	48 North	2 East
	Gun	2611	18	48 North	3 East
	Nick	2611	18	48 North	3 East
	Ox	2611	18	48 North	3 East
	Ruth	2611	18	48 North	3 East
	Sherman	2611	12	48 North	2 East
	Simmons	2611	12	48 North	2 East
	Taft	2611	18	48 North	3 East
	Yale	2611	13	48 North	2 East
	African	2624	13	48 North	2 East
	Gus	2624	13	48 North	2 East
	Roy	2624	13	48 North	2 East
	Trump	2624	13	48 North	2 East
	Maine	2626	13	48 North	2 East
	Kirby Fraction	2654	11	48 North 48 North	2 East 2 East
	McClellan Miles	2654	12	48 North	2 East
	Miles	2654	12	48 North	2 East
	Pitt	2654	12	48 North	2 East
	Baby (1/6th interest)	2856	3	47 North	2 East
	Keystone (1/6th interest)	2856	3	47 North	2 East
	Van (1/6th interest)	2856	3	47 North	2 East
	Woodrat (1/6th interest)	2856	3	47 North	2 East
279	Chief No. 2	2862	11	48 North	2 East

	Hill Mining Corp. 01 Technical Report				Page 21
	Claim Name	M.S. #	Section	Township	Range
280	Sugar	2862	11	48 North	2 East
281	Bonanza King Millsite	2868	8	48 North	3 East
282	Milo Millsite	2869	8/17	48 North	3 East
283	Flagstaff No. 2	2921	12	48 North	2 East
284	Flagstaff No. 3	2921	12	48 North	2 East
285	Flagstaff No. 4	2921	12	48 North	2 East
286	Scelinda No. 1	2921	1	48 North	2 East
287	Scelinda No. 2	2921	1	48 North	2 East
288	Scelinda No. 3	2921	1	48 North	2 East
289	Scelinda No. 4	2921	1	48 North	2 East
290	Scelinda No. 5	2921	1	48 North	2 East
291	Scelinda No. 7	2921	1	48 North	2 East
292	Scelinda No. 8	2921	1	48 North	2 East
293	Ethel	2966	11	48 North	2 East
294	Katherine	2966	11	48 North	2 East
295	Manchester	2966	11	48 North	2 East
296	McRooney	2966	11	48 North	2 East
297	Stuart No. 2	2966	11	48 North	2 East
298	Stuart No. 3	2966	11	48 North	2 East
299	Sullivan	2966	11	48 North	2 East
300	Switzerland	2966	11	48 North	2 East
301	Hoover No. 1	2975	13	48 North	2 East
302	Hoover No. 2	2975	13	48 North	2 East
303	Hoover No. 3	2975	13	48 North	2 East
304	Hoover No. 4	2975	13	48 North	2 East
305	Hoover No. 5	2975	13	48 North	2 East
306	Adath	2976	22	48 North	2 East
307	Alykris	2976	22	48 North	2 East
308	Anna Laura	2976	22	48 North	2 East
309	Atlas	2976	22	48 North	2 East
	Atlas No. 1	2976	22	48 North	2 East 2 East
310					
311	Fraction	2976	22	48 North	2 East
312	Gay	2976	22	48 North	2 East
313	Panorama	2976	23	48 North	2 East
314	Red Deer	2976	22	48 North	2 East
315	Setzer	2976	22	48 North	2 East
316	Lesley	2977	23	48 North	2 East
317	Lesley No. 2	2977	23	48 North	2 East
318	Lesley No. 3	2977	23	48 North	2 East
319	Little Ore Grande	2977	23	48 North	2 East
320	North Wellington	2977	23	48 North	2 East
321	Ore Grande No. 1	2977	23	48 North	2 East
322	Ore Grande No. 2	2977	23	48 North	2 East
323	Ore Grande No. 3	2977	23	48 North	2 East
324	Ore Grande No. 4	2977	23	48 North	2 East
325	Ore Grande No. 5	2977	23	48 North	2 East
326	Wellington	2977	23	48 North	2 East

1143-1	01 Technical Report			- ·· ·	Page 22
	Claim Name	M.S. #	Section	Township	Range
327	Marko	3051	7	48 North	3 East
328	V.M. No. 1	3051	7	48 North	3 East
329	V.M. No. 2	3051	7	48 North	3 East
330	Army	3096	22	48 North	2 East
331	Navy	3096	22	48 North	2 East
332	Oracle	3097	23	48 North	2 East
333	Orbit	3097	23	48 North	2 East
334	Oreano	3097	23	48 North	2 East
335	Ore Shoot	3097	23	48 North	2 East
336	Orient	3097	23	48 North	2 East
337	Oriental Orphan	3097	23	48 North	2 East
338	Orpheum	3097	23	48 North	2 East
339	East Midland	3108	19	48 North	3 East
340	Midland	3108	19	48 North	3 East
341	Midland No. 1	3108	24	48 North	2 East
342	Midland No. 3	3108	24	48 North	2 East
343	Midland No. 4	3108	24	48 North	2 East
344	Midland No. 5	3108	24	48 North	2 East
345	Midland No. 6	3108	24	48 North	2 East
346	Midland No. 7	3108	24	48 North	2 East
347	Midland No. 8	3108	24	48 North	2 East
348	North Midland	3108	24	48 North	2 East
349	Venture	3164	2	48 North	2 East
350	Monte Carlo No. 1	3177	18	48 North	3 East
351	Monte Carlo No. 2	3177	18	48 North	3 East
352	Monte Carlo No. 3	3177	7/18	48 North	3 East
353	Monte Carlo No. 4	3177	7/18	48 North	3 East
354	Monte Carlo No. 5	3177	18	48 North	3 East
355	L-2	3214	9	48 North	2 East
356	L-3	3214	9	48 North	2 East
357	Goth	3214	2	48 North	2 East
358	Long John	3214	7	48 North	3 East
359	L-1	3214	2	48 North	2 East
360	Spring	3298	15	48 North	3 East
361	Anaconda	3361	2	47 North	2 East
362	Apex	3361	2	47 North	2 East
363	Apex No. 2	3361	1	47 North	2 East
364	Apex No. 3	3361	1	47 North	2 East
365	Blue Bird	3361	2	47 North 47 North	2 East 2 East
			2		
366	Blue Grouse	3361		47 North	2 East
367	Bob White	3361	2	47 North	2 East
368	Butte	3361	2	47 North	2 East
369	Butte Fraction	3361	2	47 North	2 East
370	Cougar	3361	2	47 North	2 East
371	Galena	3361	1	47 North	2 East
372	Huckleberry No. 2	3361	2	47 North	2 East
373	Leopard	3361	2	47 North	2 East

	Technical Report				Page 2
C	Claim Name	M.S. #	Section	Township	Range
374 L	ynx	3361	35	47 North	2 East
375 N	MacBenn	3361	2	47 North	2 East
376 N	Marin	3361	2	47 North	2 East
377 P	Pheasant	3361	2	47 North	2 East
378 R	Robbin	3361	2	47 North	2 East
379 S	Sonora	3361	2	47 North	2 East
380 P	Pete	3389	10	48 North	2 East
381 P	Prominade	3389	10	48 North	2 East
382 S	am	3389	10	48 North	2 East
383 Z	Zeke	3389	10	48 North	2 East
384 E	Battleship Oregon	3390	14	48 North	2 East
385 C	Charly T.	3390	14	48 North	2 East
386 L	ucia	3390	14	48 North	2 East
387 N	Marblehead	3390	10	48 North	2 East
388 N	Margaret	3390	14	48 North	2 East
389 N	Vancy B.	3390	11	48 North	2 East
390 C	Dlympia	3390	10	48 North	2 East
391 P	Phil	3390	14	48 North	2 East
392 B	Black Diamond	3423	10	48 North	3 East
393 C	Carbonate	3423	3	48 North	3 East
394 E	Interprise	3423	3	48 North	3 East
395 E	Interprise Extension	3423	10	48 North	3 East
396 0	Gelatin	3423	10	48 North	3 East
397 0	Siant	3423	3	48 North	3 East
398 R	Rolling Stone	3423	10	48 North	3 East
399 B	Beta	3471	13	48 North	2 East
400 S	Spokane Central No. 1	3472	19	48 North	3 East
401 S	Spokane Central No. 2	3472	20	48 North	3 East
402 S	pokane Central No. 3	3472	20	48 North	3 East
403 S	pokane Central No. 4	3472	20	48 North	3 East
404 S	pokane Central No. 5	3472	20	48 North	3 East
405 C	Castle	3503	17	48 North	2 East
406 S	ilver King Millsite	3563	2	48 North	2 East

4.1.2 MINERAL GUARANTEE

On August 12, 2020, law firm Lyons O'Dowd issued a Title Opinion on both the surface parcels without mineral rights and different mineral claims included in the Lease. The Title Opinion reads as follows:

"Dear Sirs and Madams:

This Firm has been requested by Bunker Hill Mining Corp., a Nevada corporation ("BHMC") to provide an updated title opinion with respect to the certain real property situated in Shoshone County, Idaho. BHMC has requested that we provide an update to our title opinion expressed in a letter dated July 6, 2018 ("July 2018 Opinion"). The property consists of a combination of patented mining claims with surface rights, patented mining claims without any surface rights, and patented mining claims with surface rights are referred to herein as the "Surface Parcels" and are more particularly described in in that certain Commitment for Title Insurance, dated July 24, 2020 (First American Title File No. 630751-WA, "Title Company") attached here to as **Exhibit 1** ("Commitment") and incorporated herein by reference. The patented mining claims without any associated surface rights are referred to herein as "Mineral Parcels" and are more particularly 24, 2020 (First American Title File No. 630751-WA, "Title Company") attached here to as **Exhibit 1** ("Commitment") and incorporated herein by reference. The patented mining claims without any associated surface rights are referred to herein as "Mineral Parcels" and are more particularly described in that certain Guarantee, dated July 24, 2020 (First American Title File No. 5010500-630751B attached hereto as **Exhibit 2** ("Guarantee") and incorporated herein by reference. The Surface Parcels and the Mineral Parcels are collectively referred to herein as the "Property."

In this case, the Surface Parcels described in Exhibit 1 are being recognized for coverage by a title insurance policy to be issued by Old Republic National Title Insurance Company through its local representative First American Title Company.

The Firm's opinion of title to the Property is based on its review of the documentation, research, title examination and information described herein, and such opinion remains subject to all qualifications, exceptions, reservations, assumptions, disclaimers, and limitations outlined herein.

INTRODUCTION

When evaluating title, it is usual and customary to request a commitment of title insurance from a title company doing business in the geographical area where the land is situated. The title company reviews its records which include the documents on file with the County Recorder, and then issues a preliminary title commitment for title insurance with respect to the property. After the land is purchased, the title company issues a title insurance policy in the amount of the purchase price (or the purchase price amount selected by the purchaser). Title commitments list as "Exceptions" from insurance coverage items of record that may detract from good and merchantable title. Attorneys commonly rely on the exceptions listed in the title commitments as a basis for forming legal opinions concerning title.

Title insurance companies will not provide title insurance (or commitments) for real property interests without associated surface rights (such as the Mineral Parcels). However, some title companies will issue a mineral guarantee to identify the owners of the surface rights and mineral interests, as well as any unsatisfied leases, mortgages, liens and judgments of record. In making these determinations, the title company reviews its records which include the records on file with the County Recorder. Attorneys commonly rely on the information provided in these guarantees when forming an opinion of title with respect to mineral rights.

The property at issue in this opinion consists of a combination of patented mining claims with surface rights, patented mining claims without any surface rights, and additional land not acquired through the federal land patent process. The additional land and the patented mining claims with surface rights are referred to herein as the "Surface Parcels" and are more particularly described in the Commitment. The patented mining claims without any associated surface rights are referred to herein as "Mineral Parcels" and are more particularly described in Shoshone County.

In creating this opinion, the Firm has relied on the accuracy and completeness of the Commitment with respect to all of-record interests which may impact title to the Surface Parcels. With respect to the vested ownership interest of the Mineral Parcels, the Firm has relied on the accuracy and completeness of the Guarantee.

The Firm understands from communications with Janell Anthis, the Title Officer at First American Title Company in Kellogg, Idaho, that the description of the Property has not changed since the Firm's prior Title Opinion in July 2018 ("July 2018 Opinion") and an updated Commitment and Guarantee were provided to show any changes in title since the July 2018 Opinion. In providing the Commitment, First American also reviewed the courthouse register and confirmed that there are no other items that would affect title to the Surface Parcels as of July 24, 2020. The First American office that prepared the Commitment is located in Kellogg, Idaho. First American is a reputable title company and considered to be thorough with respect to reviewing records and keeping them on file for public inspection.

In reaching the opinions set forth herein, the Firm has also inquired of BHMC management about any occurrence or event that would have caused a change to anything stated in the July 2018 Opinion regarding the Property. Management reports that it is unaware of anything that would alter any of the facts set forth in such opinion.

In addition to these communications, the Firm has reviewed an executed copy of the Bunker Hill Mining Lease with Option to Purchase, effective November 1, 2017 (and amendments thereto) between Placer Mining Corporation, a Nevada corporation ("Placer") and BHMC. The Lease contemplates a definitive agreement to be reached by the parties in order to transfer the assets of Placer to BHMC.

As a result of the aforementioned discussions, and after reviewing the documents identified in the exceptions and the other documents noted herein, the Firm has a good understanding of the circumstances involved with the Exceptions identified in the Commitment and the Guarantee.

EXECUTIVE SUMMARY - SURFACE PARCELS

Based on the Firm's review of the Commitment and our communications with the Title Company and BHMC management and subject to the qualifications, exceptions, reservations, assumptions and disclaimers in the Commitment and set forth herein, it is the Firm's opinion that, with respect to the Surface Parcels, William M. Pangburn and Shirley A. Pangburn have good and merchantable title to the property identified as Parcels #1 and #2 in the Commitment; Placer Mining Corporation, a Nevada corporation, has good and merchantable title to the property identified as Parcels #3-38 in the Commitment. With respect to Parcel #39, title is vested with Tim Hopper, Personal Representative of the Estate of Robert Dwayne Hopper, aka Robert Hopper, deceased, Case No CV-11-12 in the District Court of the First Judicial District of the State of Idaho in and for the County of Shoshone, subject to proceedings pending in the United States Bankruptcy Court District of Idaho; RE: the Estate of Robert Dwayne Hopper, Dec'd Case No: CV-2011-12, wherein a petition for relief was filed on July 29, 2019, Case No. 19-20510-TLM; and also subject to a Notice of Pending Issue of Tax Deed issued by Shoshone County, which may convey Parcel #39 to Shoshone County via tax deed as early as August 10, 2020.

With respect to this opinion, and only for the purposes of providing a summary thereof, the most prevalent exceptions to title are noted in this Executive Summary. This summary, however, does not limit the opinions expressed in greater detail throughout the remainder of this document.

Exceptions

Issuance of the title policy (through the Commitment) is contingent on removal and satisfaction of all judgments, liens and encumbrances disclosed in the Commitment (See Schedule B-Section I Requirements (e) (requiring release or reconveyance of Exceptions #8, 9, 10, 32, 44-45, 47, 56, 58-64). The Firm recommends that any purchase agreement created for purposes of conveying the Property to BHMC require, as a condition of closing, that Placer remove all exceptions necessary for issuance of a title policy

by the Title Company prior to closing. Without limiting the foregoing and with respect to financial liens/obligations, such agreement could also reduce the purchase price in an amount necessary to satisfy such exceptions directly by BHMC. The contemplated purchase price is \$5.9 million in cash and \$4.8 million in shares of BHMC. This cash payment (with confirmation of lien amounts regarding Exceptions #63 and 64 and without addressing Exception #42, the EPA lien, which is discussed below) is sufficient to pay off the lien amounts noted in Exceptions #8, 9, 10, 44, 45, 59-61 required for issuance of a title policy. It is customary in Idaho to have the Escrow Company obtain lien payoff information, secure payment thereof out of the closing proceeds and ensure satisfaction and removal of the encumbrances prior to closing. Based on the requirements imposed in the Commitment, it is the Firm's opinion that, except for Exception #42 and with confirmation of the lien amounts in Exceptions #63 and 64, the foregoing financial obligations encumbering the Property will be satisfied and released at the time BHMC completes the purchase of the Property.

To ensure clear title with respect to the property held by William M. Pangburn, identified as Parcels #1 and 2 in the Commitment, a deed by William M. Pangburn and Shirley A. Pangburn will be required. Mr. Pangburn is believed to be a major shareholder of Placer Mining Corporation. The Firm has communicated with Mr. Ash with respect to the interests held by Mr. Pangburn. Mr. Ash reports that William M. Pangburn communicated his intent to convey the parcels prior to the sale to BHMC, as well as any interest held by his spouse. A written consent form documenting this acknowledgement was signed by Mr. and Mrs. Pangburn on December 2, 2017. An updated consent form has been drafted and was reported to be in route to Mr. and Mrs. Pangburn for execution. At the time of drafting this opinion, an executed copy of the updated consent form has not been received. With a conveyance deed executed by both William M. Pangburn and Shirley A. Pangburn, Exception #47 should be satisfied and removed by the Title Company.

To ensure clear title with respect to the property held by the Estate of Robert Hopper, identified as Parcel #39, further analysis of Exceptions #56, 57, 58 and 62 would be required. However, it is the Firm's understanding that Parcel 39 has yet to be agreed to be transferred at closing. If the Company decides to acquire Parcel 39 from the Hopper Estate, the Title Company will require proof of proper administration thereof including seeking leave of the Bankruptcy court to such a transfer as identified in Exception #62 herein. The Title Company will also require completion of items (n) through (p) of Schedule B-Section I, all of which pertain to Parcel 39.

The Firm has not provided an independent analysis of access rights to and from the Surface Parcels. However, the Firm notes that access to the Kellogg Tunnel, which is critical to the operation of the mine, can be made as follows: first using the public street of McKinley Avenue, then using

Bunker Mine Road (which is the internal roadway for the Mine Plant Short Plat subdivision and was dedicated to the public at the time of platting) and then over existing roads/mine haulage tracks across the Mill Site Parcel (located immediately north of the Parcel 1 (also sometimes referred to herein as the "Kellogg Tunnel Parcel") to the tunnel entrance pursuant to an express easement. This access easement is described in greater detail below under Exception #16. In addition, Bunker Mine Road directly abuts the northern tip of the Kellogg Tunnel Parcel; though topographic limitations exist that would make immediate access to the tunnel difficult. Thus, access to the Kellogg Tunnel could be obtained pursuant to an express easement or by extending the existing roads to reach the tunnel entrance (assuming Parcels 1 and 2 held by the Pangburns are included in a sale to BHMC).

The Firm did not perform an independent analysis of the legal descriptions provided in the Commitment with respect to the Surface Parcels and recommends retaining a surveyor to review and evaluate the same. Without limiting the foregoing, the Firm notes that the Florence claim (M.S. 2862) is limited in various respects as more particularly described in Exceptions #30, 31, 32 and 33. With respect to Exception 32 in particular, there is a cloud on title for the Florence claim held by the Department of Environmental Quality. This issue must be resolved before closing for issuance of a title policy and would likely be satisfied by a quitclaim deed executed by the Department of Environmental Quality as to the Florence Claim.

There are a number of easements encumbering the Surface Parcels. With respect to easements held by local utility companies, such as power (Exceptions #23, 27 and 29) and water and water treatment facilities

(Exceptions #35, 36, 38, 40 and 43), the Firm assumes that all local utilities are beneficial to the land, but recommends careful review of the areas encumbered to ensure such uses do not interfere with mining operations contemplated by BHMC. With respect to easements granted to third parties, such as Exceptions #24, 26, and 39, the Firm recommends a careful review of the scope of the lands encumbered, but notes that such grants are non-exclusive, meaning Placer (and its successors in interest) have the right to continue to use the area encumbered by the easement so long as it does not prevent or unreasonably limit the easement right granted. There are a few exclusive easement area (see Exception #38 regarding an exclusive grant for a railroad and portions of Exception #40 dealing with a water drainage system). The Firm recommends careful review of these encumbrances to ensure they do not interfere with mining operations, but notes that all mineral rights were reserved with respect to both exclusive grants.

Finally, there is an indemnity obligation for environmental liability that could be attributed to Shoshone County with respect to the Parcel 39 (also sometimes referred to herein as the "Rock House Parcel"), Parcel 1 and Parcel 2 (also sometimes referred to herein as the "Motor Barn Parcel") (see Exceptions #25 and 48). This indemnity is limited to potential liability incurred by Shoshone County. Although CERCLA is a joint and several liability statute (meaning any prior owner can be held fully accountable for liability obligations), the County is unlikely to have directly contributed to any environmental hazards on these parcels and would likely be entitled to potential defenses with respect to such claims. Thus, the Firm views this exception as having relatively little impact on the Property.

Exception #42 (the EPA Lien) recognizes a federal lien filed by the United States of America naming Robert Hopper and Placer Mining Corporation pursuant to Section 107(a) of the Comprehensive Environmental Responsibility Compensation and Liability Act of 1980 ("CERCLA"). The Firm is aware of the Settlement Agreement and Order on Consent for Response Action by Bunker Hill Mining Corp. addressing the Bunker Hill Superfund Site and settlement for response action by Bunker Hill Mining Corp., Purchaser under CERCLA (the "Settlement Agreement"). The Settlement Agreement contemplates a payment schedule by BHMC to the U.S. EPA totaling \$20,000,000, plus additional payments for water treatment costs. The Firm also notes a Consent Decree between the U.S., Placer and Robert Hopper which recognizes BMHC's obligations to make the payments according to the schedule (the "Consent Decree"). BHMC has disclosed that not all required payments have been made timely, but notes that efforts are being made to satisfy the same.

The full analysis of exceptions to the Commitment is included in **Exhibit 3** attached hereto, under the section titled "Analysis of Exceptions – Surface Parcels," and is subject to the qualifications and exceptions further described therein.

MINERAL CLAIMS

Based on the Firm's review of the Guarantee and our communications with the Title Company and BHMC management and subject to the qualifications, exceptions, reservations, assumptions and disclaimers in the Guarantee and set forth herein, it is the Firm's opinion that: Placer Mining Corporation, a Nevada corporation, has good and merchantable title to the property described in the unpatented mining claims identified as Parcels #1-108 in the Guarantee attached hereto as Exhibit 2.

With respect to this opinion, and only for the purposes of providing a summary thereof, the most prevalent exceptions to title are noted in this Executive Summary. This summary, however, does not limit the opinions expressed in greater detail throughout the remainder of this document.

Exceptions

The Guarantee identifies various liens and judgments encumbering the Mineral Parcels (see Exceptions 11, 12, 13, 14, 15, 16, 17 and 18 of the Guarantee) which are already addressed in the Executive Summary above with respect to Surface Parcels.

The Firm did not perform an independent analysis of the legal descriptions provided in the Commitment with respect to the Mineral Parcels and recommends retaining a surveyor to review and evaluate the same. Without limiting the foregoing, the Firm notes that M.S. 1633 Princess, M.S. 1639 Am. Silver King, M.S. 2620 Maine, M.S. 2862 Chief No. 2 and Sugar are subject to certain limitations described in Exceptions # 30, #31 and #33.

Placer's interest in Parcel # 103 in the Guarantee (M.S. 2856 Baby, M.S. 2856 Keystone, M.S. 2856 Van and M.S. 2856 Woodrat) is limited to a 1/6 total interest. Placer's interest in Parcel #27 in the Guarantee (M.S. 615 Skookum) is limited to a 7/8 interest. Any interest acquired by BHMC would be limited to the interests held by Placer.

Parcel #66 in the Guarantee (M.S. 2201, Brooklyn, New Jersey and Schut Fr.) is subject to a royalty interest. The Title Company searched its records and was unable to locate any recorded instrument outlining the scope or beneficiary of this royalty interest. Communications with Mr. Ash also indicated that there does not appear to be any active claims being made with respect to this royalty.

The Firm has not provided an independent analysis of access rights to and from the Mineral Parcels visvis surface land owned by third parties. However, the Firm notes an express grant of access over and across surface parcels owned by Bunker Hill Mining Company (U.S.), Inc. as of June 2, 1986, as more particularly described in Exception #7 (Instrument No. 342883) of the "Analysis of Exceptions - Mineral Parcels" section of Exhibit 4. The Firm also notes that Placer holds the mineral rights, as well as potential limited use of the surface of such claims, as more particularly described in Exception #5 (Instrument No. 330631) of that same section.

The full analysis of exceptions to the Guarantee is included in **Exhibit 3** attached hereto, under the section titled "Analysis of Exceptions – Mineral Parcels," and is subject to the qualifications and exceptions further described therein.

QUALIFICATIONS OF OPINION

In addition to those qualifications and conditions expressed elsewhere, this title opinion is qualified as follows:

- 1. Other than what is expressly stated herein, the Firm does not express an opinion with respect to extralateral rights associated with any of the property described in Exhibits 1 and 2.
- 2. The Firm has not researched the public records. The Firm has relied upon the accuracy and completeness of the Commitment and the Mineral Guarantee. The Firm has made no independent evaluations, inquiries, or searches with respect to the title as reported therein. This title opinion is based on the records provided by others, as mentioned above. The Firm assumes the work performed by others is complete and accurate.
- 3. This title opinion does not constitute a guarantee of title and it is not a form of title insurance. The liability of the Firm with respect to this opinion is limited to the amount of any applicable E&O insurance.

CERTAIN OTHER MATTERS EXCLUDED FROM THE OPINION

The Firm expresses no opinion as to the following:

- 1. Railroad or other rights-of-way or claims not reflected by the documents that we have examined, the existence of which may be determined from a physical examination of the property;
- 2. Possessory right and discrepancies of survey or location that might be revealed by a physical examination of the property;
- 3. Pending litigation not evidenced by a recorded notice of lis pendens and which is not disclosed in the exceptions provided by the Title Company.
- 4. Matters of fact not disclosed of record that vary from statutorily permitted presumptions of fact or statutorily created prima facie evidence of facts;
- 5. Construction liens, judgment liens and other statutory liens not reflected by the documents examined;

- 6. Unrecorded tax liens (other than those for ad valorem real property taxes);
- 7. Claims of title by persons in actual possession of all or any part of the lands under examination;
- 8. Documents not of record;
- 9. Land use or environmental laws applicable to the property; and
- 10. Any claim by Atlas Mining Group, LLC arising from or related to that civil case number CV01-17-3885 filed in the District Court of the Fourth Judicial District of the State of Idaho, in Ada County.

Unless specifically noted as having been examined, the Firm disclaims any liability for information that could have been obtained by additional searches and/or examinations.

CONCLUSION

Based on the Firm's review of the Commitment and Guarantee, the exceptions noted therein, the foregoing described communications, and subject to the qualifications, exceptions, reservations, assumptions and disclaimers in the Commitment, Guarantee and this opinion, it is the Firm's opinion that, with respect to the Surface Parcels, William M. Pangburn and Shirley A. Pangburn have good and merchantable title to the property identified as Parcels #1 and #2 in the Commitment; Placer Mining Corporation, a Nevada corporation, has good and merchantable title to the property identified as Parcels #3-38 in the Commitment. With respect to Parcel #39, title is vested with Tim Hopper, Personal Representative of the Estate of Robert Dwayne Hopper, aka Robert Hopper, deceased, Case No CV-11-12 in the District Court of the First Judicial District of the State of Idaho in and for the County of Shoshone, subject to proceedings pending in the United States Bankruptcy Court District of Idaho; RE: the Estate of Robert Dwayne Hopper, Dec'd Case No: CV-2011-12, wherein a petition for relief was filed on July 29, 2019, Case No. 19-20510-

TLM; and also subject to a Notice of Pending Issue of Tax Deed issued by Shoshone County, which may convey Parcel #39 to Shoshone County via tax deed as early as August 10, 2020.

This opinion has been prepared for the addressees listed above, at the request of BHMC, and is

contemplated to be used by BHMC for due diligence in connection with acquiring the Property. This opinion may not be shared, relied upon or used for any other purpose, or by any other party,

without the Firm's prior written consent.

The Firm is prepared to discuss any questions that may be prompted by this opinion and appreciate the opportunity to be of service.

Sincerely,

Lyons O'Dowd, PLLC"

Lyons O'Dowd later issued a clarification to the Title Opinion on the same day, which reads as follows:

Gentlemen:

This firm has been retained by Bunker Hill Mining Corp ("BHMC") for purposes of creating an opinion of title with respect to certain mining claims located in Shoshone County, Idaho and commonly referred to as the Bunker Hill Mine. The Opinion is dated August 12, 2020. The purpose of this letter is to clarify that the claims described in the Opinion are the same properties, or at least include, those identified in the Bunker Hill Mining Lease with Option to Purchase, by and between Bunker Hill Mining Corp., a Nevada corporation ("Placer") originally dated November 1, 2017 (the "Lease").

The Opinion provides an opinion of title with respect to patented mining claims with surface rights, patented mining claims without any surface rights and additional land not acquired through the General Mining Act of 1872. The additional land not acquired through the General Mining Act of 1872 and the

patented claims with surface rights are identified as "Surface Parcels" and are more specifically described in Exhibit A to the Commitment for Title Insurance, dated July 24, 2020 (First American Title File No. 630751-WA) ("Commitment").

The patented mining claims without any associated surface rights are identified as "Mineral Parcels" in the Opinion and are more particularly described in Exhibit A to Guarantee, dated July 24, 2020 (First American Title File No. 5010500-630751B) ("Guarantee").

The Lease was amended on November 1, 2019 pursuant to the Fourth Amendment to Lease with Option to Purchase ("Fourth Amendment"), by and between BHMC and Placer. The Fourth Amendment includes a 31-page exhibit identified as Exhibit A containing the property descriptions for the "Bunker Hill Mine" and "Leased Premises." The first 3 pages of Exhibit A to the Fourth Amendment (identified as pp. 6, 7 and 8 of 36) contain what the Firm understands to be lists of tax parcel numbers of all of the property owned by Placer, Hopper or Pangburn in Shoshone County. Tax parcel numbers alone are generally not considered legal descriptions. The more particular legal descriptions of the properties to be leased by and transferred to BHMC under the Fourth Amendment are more particularly described in Exhibit A thereto at pp. 9 through 36 of 36.

The purpose of this letter is to clarify and confirm that those properties identified with specificity in Exhibit A to the Fourth Amendment (at pp. 9 through 36) are included in the descriptions of the Property identified in the Commitment and the Guarantee and reviewed by the Firm in creating the Opinion, except as noted below.

The Firm notes the following differences in the descriptions contained in the Commitment and Guarantee from that described in the Fourth Amendment.

Moat (M.S. #3503) is a patented mining claim with surface rights included in Exhibit A to the Commitment as Parcel 15. Moat M.S.#3503 has not been identified as a "Surface Parcel" but is included as a claim without surface rights, on Exhibit A to the Fourth Amendment.

Alfred (M.S. #1628) (Parcel 6 in the Guarantee) is misidentified as "Alferd" in the Fourth Amendment.

Phillippine (M.S. #1663) (Parcel 8 in the Guarantee) is noted as M.S. #1633 in the Fourth Amendment.

Waverly (M.S. #1620) (Parcel 52 in the Guarantee) is noted as M.S. #1628 in the Fourth Amendment.

McLelland (M.S. #1681) (Parcel 54 in the Guarantee) is noted as M.S. #1641 in the Fourth Amendment.

Philippine (M.S. #2599) is a patented mining claim with surface rights (Parcel 8 in the Commitment). A Philippine M.S.#2599 has not been identified as a "Surface Parcel", but is included as a claim without surface rights, on Exhibit A to the Fourth Amendment.

African (M.S. #2624) (Parcel 83 in the Guarantee) is noted as M.S. #2646 in the Fourth Amendment.

Charly T. (M.S. #3390) (Parcel 99 in the Guarantee) is misidentified as "Charley T" in the Fourth Amendment.

Queen (M.S. #3015) is listed in the Fourth Amendment but is not currently identified in either the Guarantee or Commitment.

Clarification to Opinion - 2

Grant (M.S. #2204) is listed in the Fourth Amendment but is not currently identified in either the Guarantee or Commitment.

Last Chance (M.S. #2204) is listed in the Fourth Amendment but is not currently identified in either the Guarantee or Commitment.

Oriental and Orphan (M.S. #3097) (Parcel 93 in the Guarantee) are separate claims and are misidentified as "Oriental Orphan" in the Guarantee.

Long John (M.S. #3214) (Parcel 96 in the Guarantee) is noted as M.S. #3177 in the Fourth Amendment.

The following claims were included in Exhibit A to the Guarantee but were excluded from the description of the property in the Fourth Amendment.

Dandy, Jessie, Julia, Justice, Ophir and Walla Walla (M.S. #1345) (Parcel 43 in the Guarantee) are not included in the Fourth Amendment.

Lucky Chance (M.S. #1349) (Parcel 44 in the Guarantee) is not included in the Fourth Amendment.

Dewey, Sampson and Star (M.S. #2081) (Parcel 63 in the Guarantee) are not included in the Fourth Amendment.

Confidence (M.S. #2328) (Parcel 70 in the Guarantee) is not included in the Fourth Amendment.

Yreka Nos. 10, 11, 12, 13, 14, 15, 16, 17, 18, 19, 20, 21, 23, 24, 25, and 26 (M.S. #2587) (Parcel 80 in the Guarantee) are not included in the Fourth Amendment.

Eli, Evans, Gun and Ruth (M.S. #2611) (Parcel 82 in the Guarantee) are not included in the Fourth Amendment.

Bonanza King Millsite (M.S. #2868) (Parcel 85 in the Guarantee) is not included in the Fourth Amendment.

Panorama (M.S. #2976) (Parcel 89 in the Guarantee) is not included in the Fourth Amendment.

East Midland (M.S. #3108) (Parcel 94 in the Guarantee) is not included in the Fourth Amendment.

Monte Carle No. 1 and Monte Carlo No. 2 (M.S. #3177) (Parcel 96 in the Guarantee) are not included in the Fourth Amendment.

L-1 (M.S. #3214) (Parcel 97 in the Guarantee) is not included in the Fourth Amendment.

Oregon (M.S. #2274) (Parcel 104 in the Guarantee) is not included in the Fourth Amendment.

Finally, the Firm notes that the following claims were excluded from the description of the Fourth Amendment and the Commitment and/or Guarantee because they were previously excluded from the transaction by the parties:

S-1, S-2, S-3, S-4, S-5, S-6, S-7, S-8, S-11, S-12 and S-13 (M.S. #2081).

With respect to the Queen (M.S. #3015), Grant (M.S. #2204) and Last Chance (M.S. #2204) properties, the Title Company is reviewing these claims to determine their status and will provide an update on the status for their inclusion in the Guarantee or Commitment. As of the date of this letter, the Firm has not received a final response on this issue.

The Firm has provided BHMC with a list of the foregoing discrepancies between the Commitment and Guarantee and the descriptions contained in the Fourth Amendment. BHMC has communicated to the

Firm that it intends to amend the descriptions attached to the Fourth Amendment to correct said discrepancies.

The Firm has provided BHMC with a list of the claims identified in the Guarantee which are not included in the property description to the Fourth Amendment. BHMC has communicated to the Firm that it intends to amend the descriptions attached to the Fourth Amendment to include the claims excluded from the Fourth Amendment and listed in the Guarantee.

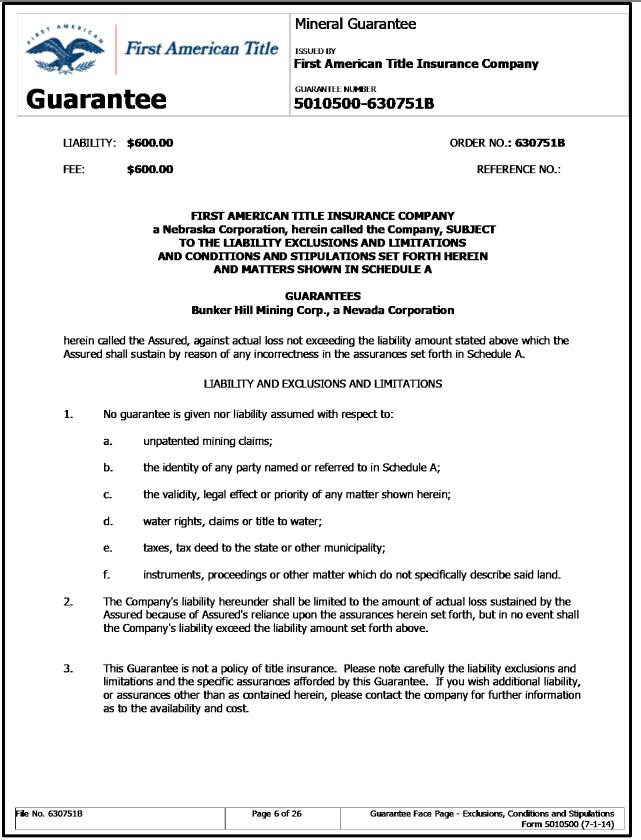
The Firm has provided BHMC with a list of the claims that were omitted in both the Fourth Amendment and the Commitment and Guarantee as a result of prior negotiations between Placer and BHMC. BHMC has communicated to the Firm that it intends to amend the descriptions attached to the Fourth Amendment to include these previously omitted claims.

As of the date of this letter, subsequent amendments to the Lease have not been formalized and will require final agreement between Placer and BHMC.

Based on the above analysis and subject to the limitations and assumptions described therein, those claims addressed in the Opinion are the same as those identified in the Fourth Amendment to the Lease between BHMC and Placer.

Sincerely, Lyons O'Dowd, PLLC"

The Mineral Guarantee issued on July 24, 2020 by First American Title Insurance Corporation is included here in its entirety:



PST AMERIC	4.	Mi	neral Guarantee			
	First America		JED BY st American Title Insurance Company			
Sche	dule A		ARANTEE NUMBER 10500-630751B			
File N	o.: 630751B					
The a	ssurances referred to herei	nabove are:				
			relative to the following described real property (but aintained and indexed by name):			
Le	egal Description attached he	ereto as Exhibit A				
as of .	July 24, 2020 at 7:30 a.m.					
	raph 1. © of the Schedule on s follows:	of Exclusions from	n Coverage of this Guarantee is hereby amended to			
	ented mining claims; provis o water.	sions in Acts autho	orizing the issuance of patents; water rights, claims or			
A.	The record owner of the See Attached Exhibit A	land (except mine	eral reservations of record) is:			
В.	Title retaining contracts of	of record:				
	None					
C.	Mineral reservations in U None	nited States and S	State Patents of record.			
D.	Mineral reservations and See below, Deeds of Rec		cord other than those contained in patents.			
E.	Unreleased oil, gas and r None	nineral leases of r	record:			
F.	Unsatisfied mortgages of None with regards to Mir					
G.	G. Liens of record. As related to Mineral Interest, see below Liens of Record					
Н.	H. Judgments of record. As related to Mineral Interest, see below Judgments of Record					
D	Deeds of Record:					
File No. 630751B		Page 7 of 26	Guarantee Face Page - Exclusions, Conditions and Stipulations Form 5010500 (7-1-14)			

- 1. Deed dated November 1, 1982 and recorded November 2, 1982 as Instrument No. 302109, records of Shoshone County, State of Idaho wherein The Bunker Hill Company, a Delaware corporation is the grantor and Bunker Limited Partnership, an Idaho limited liability partnership is the grantee.
- 2. Deed dated June 2, 1986 and recorded June 12, 1986 as Instrument No. 323172, records of Shoshone County, State of Idaho wherein Bunker Limited Partnership is the grantor and Syringa Minerals Corporation, a Delaware corporation is the grantee.
- 3. Correction Deed dated June 2, 1986 and recorded May 4, 1987 as Instrument No. 328074, records of Shoshone County, State of Idaho wherein Bunker Limited Partnership is the grantor and Syringa Minerals Corporation, a Delaware corporation is the grantee.
- 4. Correction Deed dated June 2, 1986 and recorded May 22, 1987 as Instrument No. 328312, records of Shoshone County, State of Idaho wherein Bunker Limited Partnership is the grantor and Syringa Minerals Corporation, a Delaware corporation is the grantee.
- 5. Deed dated August 11, 1987 and recorded October 27, 1987 as Instrument No. 330631, records of Shoshone County, State of Idaho wherein Syringa Minerals Corporation is the grantor and Minerals Corporation of Idaho, Inc., a Washington corporation is th grantor.
- 6. Correction Deed recorded November 24, 1987 as Instrument No. 331020, records of Shoshone County, State of Idaho wherein Bunker Limited Partnership is the grantor and Syringa Minerals Corporation, a Delaware corporation is the grantee.
- 7. Restated and Corrected Deed recorded as Instrument No. 342883, records of Shoshone County, State of Idaho wherein Bunker Limited Partnership is the grantor and Bunker Hill Mining Company (U.S.), Inc. an Idaho corporation is the grantee.
- 8. Restated and Corrected Deed dated June 2, 1986 and recorded August 6, 1990 as Instrument No. 343093, records of Shoshone County, State of Idaho wherein Bunker Limited Partnership is the grantor and Bunker Hill Mining Company (U.S.), Inc., an Idaho corporation is the grantee.
- 9. Warranty Deed dated April 28, 1992 and recorded May 1, 1992 as Instrument No. 352133, records of Shoshone County, State of Idaho wherein the Bunker Hill Company (U.S.) Inc. is the grantor and Placer Mining Corporation is the grantee.
- 10. Correction Deed dated July 14, 1992 and recorded July 23, 1992 as Instrument No. 353115, records of Shoshone County, State of Idaho, wherein Bunker Hill Mining Company, (U.S.), Inc. is the seller and Placer Mining Corporation, Inc., a Nevada corporation is the buyer.

Liens of Record:

11. Notice of Lien in favor of the State of Idaho Debtor: The New Bunker Hill Mining Co. For: Unpaid Employee Contributions Filing Agency: Idaho Department of Labor Filed: November 13, 2015 Lien number: T20152024595

File No. 630751B	Page 8 of 26	Guarantee Face Page - Exclusions, Conditions and Stipulations
		Form 5010500 (7-1-14)

F∎e No. 630751	3	Page 9 of 26	Guarantee Face Page - Exclusions, Conditions and Stipul Form 5010500 (7-	
16.	inclusive Creditor: Fox Rothschild LLP Amount: \$107,553.79 Recorded: June 19, 2019 as	.; Does I through X, ir Instrument No. 499650 the the District Court o	nclusive; and Roe Business Entities I through X, 0 of the First Judicial District of the State of Idaho in	
15.	Judgment for amounts due to Debtor: Bunker Hill Ventures Creditor: Lori Toews Amount: \$24,632.94 Recorded: April 4, 2019 as I Case No: CV-2017-494, in t and for the County of Shosho	s, LLC and Placer Mining nstrument No. 498840 he the District Court of		
14.	guarantor Creditor: Western States Eq Rental Store Amount: \$55,000.00 Recorded: July 27, 2016 as	ration, a Nevada Corpo uipment Company, an 1 Instrument No. 485875	oration and Robert J. Hopper, Jr., individually and Idaho corporation, and doing business as the Cat 5 the Fourth Judicial District of the State of Idaho in	
13.	Mining Co., an Idaho Corpor Continental Metallurgical Se State Tax Commission Defen April 25, 2016, as Instrumen Claim of Lien filed by Da	ation, The New Bunker vices, a Montana, LLC dant, to , Case No. CV- t No. 484768. The Bisaro, dba The Rer The New Bunker Hill Co	ante Bisaro, dba D& G Rentals Plaintiff vs. Placer r Hill Company and its owner Robert Hopper Jr, C and State of Idaho, Department of Labor and -2016-201. Notice of Pendency of Action recorded ntal Store against Placer Mining Corporation, o. in the amount of \$29,141.90 recorded October	
	Debtor: Bunker Hill Ventures For: Wages Filing Agency: Idaho Depart Filed: April 5, 2016 Lien number: T2016206759 Judgments of Record:	ment of Labor		
12.	Notice of Lien in favor of the Debtor: Bunker Hill Venture			

mie NO. 03075	LD	rage 10 of 26	Guarance Face Page - Exclu	Isions, Conditions and Stipulations Form 5010500 (7-1-14)
File No. 63075:	IB	Page 10 of 26	Guarantee Fare Pare - Fyrli	usions, Conditions and Stipulations
	Authorized Countersignature			
Ву	Juin H	Theflicam		
Fi	rst American Title Company	/ .		
	Case No.: 19-20510-TLM (N 501418)		e recorded October 28, 2019	, as Instrument No.
	District: Idaho Debtor: Robert D. Hopper Date of filing: July 29, 2019			
18.	and for the County of Shosh Subject to proceedings pend		ourt.	
	Recorded: June 19, 2019 as Case No: CV40-19-0253, in	the the District Court of		the State of Idaho in
	inclusive Creditor: Fox Rothschild LLP Amount: \$39,629.55)		
17.	Judgment for amounts due t Debtor: Placer Mining Corp		nclusive; and Roe Business I	Entities I through X,
				Page 37

Page 38

EXHIBIT A

The record owners of the land (except minerals reservations of record) are:

Golf, LLC, an Idaho limited liability company as to Parcels 1-16, 18, 53, 97 and 108. (Subject to Galena Ridge Subdivision owners of record)

Norid LLC, an Idaho limited liability company as to Parcels 17, 107

Northern Enterprises, LLC, an Idaho limited liability company as to Parcels 19-21, 26, 33, 39, 40, 42, 55-57, 59, 74-75, 79, and 81

CeQuel III Communications I., LLC, a Delaware limited liability company as to a portion of Parcel 25

C&E Tree Farm, LLC, an Idaho limited liability company as to Parcels 22-25, 27, 30-32, 34-36, 41, 45-51, 54, 58-59, 61, 64-67, 70-73, 75-78, 83-84, 87, 98-100

Powder, LLC, an Idaho limited liability company as to Parcels 28-29, 43,63, 69, 80, 82, 91, 94-96, 101

Stimson Lumber Company, an Oregon Corporation as to Parcels 37-39, 44,47, 52-53, 57, 63, 68, 80, 83, 100

Riley Creek Lumber Company, a Nevada Corporation as to Parcels 47, 51-52, 60, 62, 80, 88-90, 92-93, 102

Mil, L.C., an Idaho limited liability company as to Parcels 85, 106

Eric Bowen, as to Parcels 70, 86

Constitution Mining Company, an Idaho corporation as to Parcel 103

Crescent Silver, LLC, a Delaware limited liability company as to Parcels 104, 105

PARCEL 1:

Reeves, M.S. 1412 Patented Mining Claim situated in Yreka Mining District in Section 2, Township 48 North, Range 2 East, B.M., Shoshone County, State of Idaho. Patent recorded in Book 8, Deeds, at page 66.

PARCEL 2:

Packard, M.S. 1413 Patented Mining Claim situated in Yreka Mining District in Section 2, Township 48 North, Range 2 East, B.M., Shoshone County, State of Idaho. Patent recorded in Book A, Patents, at page 193.

PARCEL 3:

Quaker, M.S. 1414 Patented Mining Claim situated in Yreka Mining District in Section 2, Township 48 North, Range 2 East, B.M., Shoshone County, State of Idaho. Patent recorded in Book A, Patents, at page 388.

PARCEL 4:

Danish, M.S. 1503 Amended Patented Mining Claim situated in Yreka Mining District in			
File No. 630751B	Page 11 of 26	Guarantee Face Page - Exclusions, Conditions and Stipulations	
		Form 5010500 (7-1-14)	

Section 2, Township 48 north, Range 2 East, B.M., Shoshone County, State of Idaho. Patent recorded as Instrument No. 209774, records of Shoshone County, State of Idaho.

PARCEL 5:

Alfred and Maggie, M.S. 1628 Patented Mining Claims situated in Yreka Mining District in Section 2, Township 48 North, Range 2 East, B.M., Shoshone County, State of Idaho. Patent recorded in Book A, Patents, at page 247.

PARCEL 6:

Princess, M.S. 1633 Patented Mining Claim situated in Yreka Mining District in Section 11, Township 48 North, Range 2 East, B.M., Shoshone County, State of Idaho. Patent recorded in Book A, Patents, at page 301.

PARCEL 7:

Royal Knight and Silver King, M.S. 1639 Amended Patented Mining Claims situated in Yreka Mining District in Section 11, Township 48 North, Range 2 East, B.M., Shoshone County, State of Idaho. Patent recorded in Book A, Patents, at page 304.

PARCEL 8:

Phillippine, M.S. 1663 Patented Mining Claim situated in Yreka Mining District in Section 2, Township 48 North, Range 2 East, B.M., Shoshone County, State of Idaho. Patent recorded in Book A, Patents, at page 322.

PARCEL 9:

Harrison, M.S. 1664 Patented Mining Claim situated in Yreka Mining District in Section 11, Township 48 North, Range 2 East, B.M., Shoshone County, State of Idaho. Patent recorded in Book A, Patents, at page 307.

PARCEL 10:

Ninety-Six (96), M.S. 1715 Patented Mining Claim situated in Yreka Mining District in Section 11, Township 48 North, Range 2 East, B.M., Shoshone County, State of Idaho. Patent recorded in Book A, Patents, at page 349.

PARCEL 11:

Lydia Fraction, Mabel, Manila, O.K., O.K. Western, Sunny and Whippoorwill, M.S. 1723 Patented Mining Claim situated in Yreka Mining District in Section 2, Township 48 North, Range 2 East, B.M., Shoshone County, State of Idaho. Patent recorded in Book 28, Deeds, at page 446.

PARCEL 12:

William Lambert Fraction, M.S. 1945 Patented Mining Claim situated in Yreka Mining District in Section 2, Township 48 North, Range 2 East, B.M., Shoshone County, State of Idaho. Patent recorded in Book 1, Deeds, at page 580.

PARCEL 13:

Band, M.S. 2507 Patented Mining Claim situated in Yreka Mining District in Section 2, Township 48 North, Range 2 East, B.M., Shoshone County, State of Idaho. Patent recorded in Book 41, Deeds, at page 251.

PARCEL 14:

File No. 630751B	Page 12 of 26	Guarantee Face Page - Exclusions, Conditions and Stipulations
		Form 5010500 (7-1-14)

····			-0	
	East, B.M., Shoshone	in Yreka Mining District in Section 11, County, State of Idaho. Patent recorded in		
PARCEL 15:				
-	East, B.M., Shoshone	d in Yreka Mining District in Section 2, County, State of Idaho. Patent recorded in		
PARCEL 16:				
	and 9, Township 48 N	Patent Mining Claim situated in Yreka Iorth, Range 2 East, B.M., Shoshone 4, Deeds, at page 284.		
PARCEL 17:				
	East, B.M., Shoshone	in Yreka Mining District in Section 17, County, State of Idaho. Patent recorded in		
PARCEL 18:				
	n, Range 2 East, B.M.,	aim situated in Yreka Mining District in Shoshone County, State of Idaho. Patent		
PARCEL 19:				
	je 2 East, B. <mark>M</mark> ., Shosh	ituated in Yreka Mining District in Section one County, State of Idaho. Patent		
PARCEL 20:				
	East, B.M., Shoshone	n Yreka Mining District in Section 12, County, State of Idaho. Patent recorded ounty, State of Idaho.		
PARCEL 21:				
•		ated in Yreka Mining District in Section 12, County, State of Idaho. Patent recorded in		
PARCEL 22:	PARCEL 22:			
	je 2 East, B.M., Shosh	wated in Yreka Mining District in Section one County, State of Idaho. Patent		
	East, B.M., Shoshone	Yreka Mining District in Section 12, County, State of Idaho. Patent recorded in		
PARCEL 24:				
File No. 630751B	Page 13 of 26	Guarantee Face Page - Exclusions, Conditions and Stipul Form 5010500 (7		

Oakland, M.S. 569 Patented Mining Claim situated in Yreka Mining District in Section 11, Township 48 North, Range 2 East, B.M., Shoshone County, State of Idaho. Patent recorded in Book A, Patents, at page 235. PARCEL 25: Jackass, M.S. 586 Amended Patented Mining Claim situated in Yreka Mining District in Section 13, Township 48 North, Range 2 East, B.M., Shoshone County, State of Idaho. Patent recorded in Book 6, Deeds, at page 75. PARCEL 26: Lackawana, M.S. 614 Patented Mining Claim situated in Yreka Mining District in Section 13, Township 48 North, Range 2 East, B.M., Shoshone County, State of Idaho. Patent recorded in Book 6, Patents, at page 260. PARCEL 27: Skookum, M.S. 615 Patented Mining Claim situated in Yreka Mining District in Section 12, Township 48 North, Range 2 East, B.M., Shoshone County, State of Idaho. Patent recorded in Book X, Deeds, at page 313 PARCEL 28: Rolling Stone, M.S. 619 Patented Mining Claim situated in Yreka Mining District in Section 18, Township 48 North, Range 3 East, B.M., Shoshone County, State of Idaho. Patent recorded in Book 38, Deeds, at page 484. PARCEL 29: Fairview, M.S. 621 Patented Mining Claim situated in Yreka Mining District in Section 18, Township 48 North, Range 3 East, B.M., Shoshone County, State of Idaho. Patent recorded in Book A, Patents, at page 301. PARCEL 30: San Carlos, M.S. 750 Patented Mining Claim situated in Yreka Mining District in Section 12, Township 48 North, Range 2 East, B.M., Shoshone County, State of Idaho. Patent recorded in Book A, Patents, at page 535. PARCEL 31: Ontario Fraction, M.S. 755 Patented Mining Claim situated in Yreka Mining District in Section 11, Township 48 North, Range 2 East, B.M., Shoshone County, State of Idaho. Patent recorded in Book A, Patents, at page 382. PARCEL 32: Sold Again Fraction, M.S. 933 Patented Mining Claim situated in Yreka Mining District in Section 12, Township 48 North, Range 2 East, B.M., Shoshone County, State of Idaho. Patent recorded in Book 9, Deeds, at page 207. PARCEL 33: Republican Fraction, M.S. 959 Patented Mining Claim situated in Yreka Mining District in Section 12, Township 48 North, Range 2 East, B.M., Shoshone County, State of Idaho. Patent recorded in Book A, Patents, at page 301.

File No. 630751B	Page 14 of 26	Guarantee Face Page - Exclusions, Conditions and Stipulations
	_	Form 5010500 (7-1-14)

PARCEL 34:

Likely, M.S. 1298 Patented Mining Claim situated in Yreka Mining District in Section 12, Township 48 North, Range 2 East, B.M., Shoshone County, State of Idaho. Patent recorded in Book B, Patents, at page 25.

PARCEL 35:

Apex, Rambler and Tip Top, M.S. 1041 Patented Mining Claim situated in Yreka Mining District in Section 11, Township 48 North, Range 2 East, B.M., Shoshone County, State of Idaho. Patent recorded in Book A, Patents, at page 139.

PARCEL 36:

Butte, Cariboo, Good Luck, Jersey Fraction and Lilly May, M.S. 1220 Patented Mining Claim situated in Yreka Mining District in Sections 11 and 12, Township 48 North, Range 2 East, B.M., Shoshone County, State of Idaho. Patent recorded in Book 24, Deeds, at page 23.

PARCEL 37:

Mabundaland, Mashonaland, Matabelaland, Stopping and Zululand, M.S. 1227 Patented Mining Claim situated in Yreka Mining District in Section 13, Township 48 North, Range 2 East, B.M., Shoshone County, State of Idaho. Patent recorded in Book 38, Deeds, at page 481.

PARCEL 38:

Alla, Bonanza Fraction, East, Ironhill, Lacrosse, Miners Delight, No Name, Ollie McMillin, Schofield, Sullivan Extension and Summit, M.S. 1228 Patented Mining Claim situated in Yreka Mining District in Section 13, Township 48 North, Range 2 East, B.M., and in Section 18, Township 48 North, Range 3 East, B.M., Shoshone County, State of Idaho. Patent recorded in Book A, Patents, at page 301.

PARCEL 39:

Allie, Blue Bird, Bought Again, Josie, Maple, Offset, Rookery and Susie, M.S. 1229 Patented Mining Claim situated in Yreka Mining District in Section 13, Township 48 North, Range 2 East, B.M., Shoshone County, State of Idaho. Patent recorded in Book 20, Deeds, at page 580.

PARCEL 40:

Hornet M.S. 1325 Amended Patented Mining Claim situated in Yreka Mining District in Section 12, Township 48 North, Range 2 East, B.M., Shoshone County, State of Idaho. Patent recorded in Book A, Patents, at page 607.

PARCEL 41:

King, M.S. 1325 Patented Mining Claim situated in Yreka Mining District in Section 12, Township 48 North, Range 2 East, B.M., Shoshone County, State of Idaho. Patent recorded in Book A, Patents, at page 295

Parcel 42:

Sampson, M.S. 1328 Patented Mining Claim situated in Yreka Mining District in Section 12, Township 48 North, Range 2 East, B.M., Shoshone County, State of Idaho. Patent recorded in Book A, Patents, at page 196.

File No. 630751B	Page 15 of 26	Guarantee Face Page - Exclusions, Conditions and Stipulations
		Form 5010500 (7-1-14)

PARCEL 43:

Comstock, Daisy, Dandy, Jessie, Julia, Justice, Ophir and Walla Walla, M.S. 1345 Patented Mining Claim situated in Yreka Mining District in Section 18, Township 48 North, Range 3 East, B.M., Shoshone County, State of Idaho. Patent recorded in Book 20, Deeds, at page 584.

PARCEL 44:

Lucky Chance, M.S. 1349 Patented Mining Claim situated in Yreka Mining District in Section 18, Township 48 North, Range 3 East, B.M., Shoshone County, State of Idaho. Patent recorded in Book 15, Deeds, at page 494.

PARCEL 45:

Excelsior, M.S. 1356 Patented Mining Claim situated in Yreka Mining District in Section 11, Township 48 North, Range 2 East, B.M., Shoshone County, State of Idaho. Patent recorded in Book A, Patents, at page 157.

PARCEL 46:

No. 1, No. 2, No. 3 and No. 4, M.S. 1357 Patented Mining Claim situated in Yreka Mining District in Section 11, Township 48 North, Range 2 East, B.M., Shoshone County, State of Idaho. Patent recorded in Book 18, Deeds, at page 234.

PARCEL 47:

Carter, Coxey, Deadwood, Debs, Hamilton, Hard Cash and Nevada, M.S. 1466 Patented Mining Claim situated in Yreka Mining District in Sections 11 and 14, Township 48 North, Range 2 East, B.M., Shoshone County, State of Idaho. Patent recorded in Book 20, Patents, at page 577.

PARCEL 48:

Arizona, M. S. 1488 Patented Mining Claim situated in Yreka Mining District in Section 12, Township 48 North, Range 2 East, B.M., Shoshone County, State of Idaho. Patent recorded in Book A, Patents, at page 199.

PARCEL 49:

Wheelbarrow, M.S. 1526 Patented Mining Claim situated in Yreka Mining District in Section 12, Township 48 North, Range 2 East, B.M., Shoshone County, State of Idaho. Patent recorded in Book A, Patents, at page 442.

PARCEL 50:

New Era, M.S. 1527 Patented Mining Claim situated in Yreka Mining District in Section 12, Township 48 North, Range 2 East, B.M., Shoshone County, State of Idaho. Patent recorded in Book A, Patents, at page 478.

PARCEL 51:

Hamilton Fraction, M.S. 1619 Patented Mining Claim situated in Yreka Mining District in Section 11, Township 48 North, Range 2 East, B.M., Shoshone County, State of Idaho. Patent recorded in Book A, Patents, at page 289.

PARCEL 52:

Berniece, Mountain King, Mountain Queen, Southern Beauty and Waverly, M.S. 1620

File No. 630751B	Page 16 of 26	Guarantee Face Page - Exclusions, Conditions and Stipulations
		Form 5010500 (7-1-14)

Patented Mining Claim situated in Yreka Mining District in Section 14, Township 48 North, Range 2 East, B.M., Shoshone County, State of Idaho. Patent recorded in Book A, Patents, at page 292. PARCEL 53: Good Enough, M.S. 1628 Patented Mining Claim situated in Yreka Mining District in Section 2, Township 48 North, Range 2 East, B.M., Shoshone County, State of Idaho. Patent recorded in Book A, Patents, at page 247. PARCEL 54: McLelland, M.S. 1681 Patented Mining Claim situated in Yreka Mining District in Section 11, Township 48 North, Range 2 East, B.M., Shoshone County, State of Idaho. Patent recorded in Book A, Patents, at page 622 PARCEL 55: Stemwinder, M.S. 1830 Patented Mining Claim situated in Yreka Mining District in Section 12, Township 48 North, Range 2 East, B.M., Shoshone County, State of Idaho. Patent recorded in Book 35, Deeds, at page 437. PARCEL 56: Utah, M.S. 1882 Patented Mining Claim situated in Yreka Mining District in Section 12, Township 48 North, Range 2 East, B.M., Shoshone County, State of Idaho. Patent recorded in Book A, Patents, at page 415. PARCEL 57: Butternut and Homestake, M.S. 1916 Patented Mining Claim situated in Yreka Mining District in Section 13, Township 48 North, Range 2 East, B.M., Shoshone County, State of Idaho. Patent recorded in Book 38, Deeds, at page 434. PARCEL 58: Overlap, M.S. 2052 Patented Mining Claim situated in Yreka Mining District in Section 12, Township 48 North, Range 2 East, B.M., Shoshone County, State of Idaho. Patent recorded in Book A, Patents, at page 532. PARCEL 59: Bee, Combination, Hawk, Idaho, Iowa, Oregon, Scorpion Fraction and Washington, M.S. 2072 Patented Mining Claim situated in Yreka Mining District in Section 12, Township 48 North, Range 2 East, B.M., Shoshone County, State of Idaho. Patent recorded in Book 33, Deeds, at page 459. PARCEL 60: Eighty-Five (85), Iowa No. 2, K-10, K-11, K-12, K-13, K-16, K-17, K-18, K-19, K-20, K-21, K-

Cignity-rive (65), 10wa No. 2, K-10, K-11, K-12, K-13, K-16, K-17, K-18, K-19, K-20, K-21, K-22, K-23, K-28, K-29, K-30, K-31, K-32, K-39, Minnesota, Missouri No. 2, Ninety-One (91) and Ninety-two (92), M.S. 2077 Patented Mining Claim situated in Yreka Mining District in Sections 14, 15 and 22, Township 48 North, Range 2 East, B.M., Shoshone County, State of Idaho. Patent recorded in Book 34, Patents, at page 425.

PARCEL 61:

Chain, M.S. 2078 Patented Mining Claim situated in Yreka Mining District in Section 12, Township 48 North, Range 2 East, B.M., Shoshone County, State of Idaho. Patent recorded in

File No. 630751B	Page 17 of 26	Guarantee Face Page - Exclusions, Conditions and Stipulations
	_	Form 5010500 (7-1-14)

Book 38, Deeds, at page 432.

PARCEL 62:

K-1, K-2, K-3, K-4, K-5, K-6, K-7, K-8, K-9, K-14, K-15, K-24, K-25, K-26, K-27, K-33, K-34, K-35, K-36, K-37, K-38, Kansas, Missouri and Texas, M.S. 2080 Patented Mining Claim situated in Yreka Mining District in Sections 14 and 23, Township 48 North, Range 2 East, B.M., Shoshone County, State of Idaho. Patent recorded in Book 34, Patents, at page 440.

PARCEL 63:

Bear, Black, Brown, Dewey, Ito, Oyama, S-9, S-10, Sampson, Sarnia and Star, M. S. 2081 Patented Mining Claim situated in Yreka Mining District in Sections 13, Township 48 North, Range 2 East, B.M., Shoshone County, State of Idaho. Patent recorded in Book 34, Patents, at page 456.

PARCEL 64:

Sims, M.S. 2186 Patented Mining Claim situated in Yreka Mining District in Section 12, Township 48 North, Range 2 East, B.M., Shoshone County, State of Idaho. Patent recorded in Book B, Patents, at page 23.

PARCEL 65:

Lincoln, M.S. 2187 Patented Mining Claim situated in Yreka Mining District in Section 12, Township 48 North, Range 2 East, B.M., Shoshone County, State of Idaho. Patent recorded in Book 40, Deeds, at page 126.

PARCEL 66:

Brooklyn, New Jersey and Schute Fraction, M.S. 2201 Patented Mining Claim situated in Yreka Mining District in Section 10, Township 48 North, Range 2 East, B.M., Shoshone County, State of Idaho. Patent recorded in Book 38, Deeds, at page 52.

PARCEL 67:

Cheyenne, M.S. 2249 Patented Mining Claim situated in Yreka Mining District in Section 12, Township 48 North, Range 2 East, B.M., Shoshone County, State of Idaho. Patent recorded in Book 42, Deeds, at page 505.

PARCEL 68:

Buckeye, M.S. 2250 Patented Mining Claim situated in Yreka Mining District in Section 13, Township 48 North, Range 2 East, B.M., Shoshone County, State of Idaho.

PARCEL 69:

Timothy Fraction, M.S. 2274 Patented Mining Claim situated in Yreka Mining District in Section 18, Township 48 North, Range 3 East, B.M., Shoshone County, State of Idaho. Patent recorded in Book 43, Deeds, at page 36.

PARCEL 70:

Confidence and Flagstaff, M.S. 2328 Patented Mining Claim situated in Yreka Mining District in Section 12, Township 48 North, Range 2 East, B.M., and in Section 7, Township 48 North, Range 3 East, B.M., Shoshone County, State of Idaho. Patent recorded in Book B, Patents, at page 27.

PARCEL 71:

File No. 630751B	Page 18 of 26	Guarantee Face Page - Exclusions, Conditions and Stipulations
		Form 5010500 (7-1-14)

Norman, M.S. 2368 Patented Mining Claim situated in Yreka Mining District in Section 11, Township 48 North, Range 2 East, B.M., Shoshone County, State of Idaho. Patent recorded in Book 41, Deeds, at page 410. PARCEL 72: Grant, M.S. 2369 Patented Mining Claim situated in Yreka Mining District in Section 11, Township 48 North, Range 2 East, B.M., Shoshone County, State of Idaho. Patent recorded in Book 41, Deeds, at page 408. PARCEL 73: Cypress, M.S. 2429 Patented Mining Claim situated in Yreka Mining District in Section 12, Township 48 North, Range 2 East, B.M., Shoshone County, State of Idaho. Patent recorded in Book 41, Deeds, at page 255. PARCEL 74: Hickory and Spruce Fraction, M.S. 2432 Patented Mining Claim situated in Yreka Mining District in Section 13, Township 48 North, Range 2 East, B.M., Shoshone County, State of Idaho. Patent recorded in Book 41, Deeds, at page 253. PARCEL 75: Helen Marr and Hemlock, M.S. 2452 Patented Mining Claim situated in Yreka Mining District in Sections 12 and 13, Township 48 North, Range 2 East, B.M., Shoshone County, State of Idaho. Patent recorded in Book 41, Deeds, at page 415. PARCEL 76: Spokane, M.S. 2509 Patented Mining Claim situated in Yreka Mining District in Section 12, Township 48 North, Range 2 East, B.M., Shoshone County, State of Idaho. Patent recorded in Book 41, Deeds, at page 305. PARCEL 77: Heart, Jack, Key, Queen and Teddy, M.S. 2511 Patented Mining Claim situated in Yreka Mining District in Section 12, Township 48 North, Range 2 East, B.M., Shoshone County, State of Idaho. Patent recorded in Book 45, Deeds, at page 21. PARCEL 78: Ace, Club, Diamond, Nellie, Roman and Spade, M.S. 2583 Patented Mining Claim situated in Yreka Mining District in Sections 11 and 12, Township 48 North, Range 2 East, B.M., Shoshone County, State of Idaho. Patent recorded in Book 47, Deeds, at page 196. PARCEL 79: Brady, M.S. 2584 Patented Mining Claim situated in Yreka Mining District in Section 12, Township 48 North, Range 2 East, B.M., Shoshone County, State of Idaho. Patent recorded in Book 43, Deeds, at page 135. PARCEL 80: A, B, C, D, E, F, Drew, Edna, Emily Grace, Foster, K-40, Lilly, Medium, Missing Link, No. 1, No. 2, Peak, Penfield, Sliver, Snowline, Yreka No. 10, Yreka No. 11, Yreka, No. 12, Yreka No. 13, Yreka No. 14, Yreka No. 15, Yreka No. 16, Yreka No. 17, Yreka no. 18, Yreka No. 19, Yreka No. 20, Yreka no. 21, Yreka No. 22, Yreka No. 23, Yreka No. 24, Yreka No. 25 and Yreka No.

File No. 630751B	Page 19 of 26	Guarantee Face Page - Exclusions, Conditions and Stipulations
		Form 5010500 (7-1-14)

26, M.S. 2587 Patented Mining Claim situated in Yreka Mining District in Sections 13, 24 and 25, Township 48 North, Range 2 East, B.M., and in Sections 19 and 30, Township 48 North, Range 3 East, B.M., Shoshone County, State of Idaho. Patent recorded in Book 57, Deeds, at page 597 and in Book 57, Deeds, page 85.
PARCEL 81:
Boer and Grant, M.S. 2599 Patented Mining Claim situated in Yreka Mining District in Section 12, Township 48 North, Range 2 East, B.M., Shoshone County, State of Idaho. Patent recorded in Book 57, Deeds, page 85.

PARCEL 82:

Asset, Childs, Eli, Evans, Gun, Nick, Ox, Ruth, Sherman, Simmons, Taft and Yale, M.S. 2611 Patented Mining Claim situated in Yreka Mining District in Sections 12 and 13, Township 48 North, Range 2 East, B.M., and in Section 18, Township 48 North, Range 3 East, B.M., Shoshone County, State of Idaho. Patent recorded in Book 56, Deeds, at page 99.

PARCEL 83:

African, Gus, Roy and Trump, M.S. 2624 Patented Mining Claim situated in Yreka Mining District in Section 13, Township 48 North, Range 2 East, B.M., Shoshone County, State of Idaho. Patent recorded in Book 43, Deeds, at page 561.

PARCEL 84:

Kirby Fraction, McClellan, Miles and Pitt, M.S. 2654 Patented Mining Claim situated in Yreka Mining District in Section 12, Township 48 North, Range 2 East, B.M., Shoshone County, State of Idaho. Patent recorded in Book 47, Deeds, at page 632.

PARCEL 85:

Bonanza King Millsite, M.S. 2868 Patented Mining Claim situated in Yreka Mining District in Section 8, Township 48 North, Range 3 East, B.M., Shoshone County, State of Idaho. Patent recorded in Book 61, Deeds, at page 112.

PARCEL 86:

Flagstaff No. 2, Flagstaff No. 3, Flagstaff No. 4, Scelinda No. 1, Scelinda No. 2, Scelinda No. 3, Scelinda No. 4, Scelinda No. 5, Scelinda No. 7 and Scelinda No. 8, M.S. 2921 Patented Mining Claim situated in Yreka Mining District in Sections 1 and 12, Township 48 North, Range 2 East, B.M., and in Section 7, Township 48 North, Range 3 East, B.M., Shoshone County, State of Idaho. Patent recorded in Book 59, Deeds, at page 120.

PARCEL 87:

Ethel, Katherine, Manchester, McRooney, Stuart No. 2, Stuart No. 3, Sullivan and Switzerland, M.S. 2966 Patented Mining Claim situated in Yreka Mining District in Sections 10 and 11, Township 48 North, Range 2 East, B.M., Shoshone County, State of Idaho. Patent recorded in Book 56, Deeds, at page 482.

PARCEL 88:

Hoover No. 1, Hoover No. 2, Hoover No. 3, Hoover No. 4 and Hoover No. 5, M.S. 2975 Patented Mining Claim situated in Yreka Mining District in Sections 13 and 14, Township 48 North, Range 2 East, B.M., Shoshone County, State of Idaho. Patent recorded in Book 56, Deeds, at page 490.

PARCEL 89:

File No. 630751B	Page 20 of 26	Guarantee Face Page - Exclusions, Conditions and Stipulations
		Form 5010500 (7-1-14)

Adath, Alykris, Anna Laura, Atlas, Atlas No. 1, Fraction, Gay, Panorama, Red Deer and Setzer, M.S. 2976 Patented Mining Claim situated in Yreka Mining District in Sections 22 and 23, Township 48 North, Range 2 East, B.M., and in Section 7, Township 48 North, Range 3 East, B.M., Shoshone County, State of Idaho. Patent recorded in Book 56, Deeds, at page 493.

PARCEL 90:

Lesley, Lesley No. 2, Lesley No. 3, Little Ore Grande, North Wellington, Ore Grande No. 1, Ore Grande No. 2, Ore Grande No. 3, Ore Grande No. 4, Ore Grande no. 5 and Wellington M.S. 2977 Patented Mining Claim situated in Yreka Mining District in Sections 23 and 26, Township 48 North, Range 2 East, B.M., Shoshone County, State of Idaho. Patent recorded in Book 56, Deeds, at page 496.

PARCEL 91:

Marko, V.M. No. 1 and V.M. No. 2, M.S. 3051 Patented Mining Claim situated in Yreka Mining District in Sections 7 and 18, Township 48 North, Range 3 East, B.M., Shoshone County, State of Idaho. Patent recorded in Book 59, Deeds, at page 78.

PARCEL 92:

Army and Navy, M.S. 3096 Patented Mining Claim situated in Yreka Mining District in Section 22, Township 48 North, Range 2 East, B.M., Shoshone County, State of Idaho. Patent recorded in Book 60, Deeds, at page 223.

PARCEL 93:

Oracle, Orbit, Oreano, Ore Shoot, Orient, Oriental Orphan and Orpheum, M.S. 3097 Patented Mining Claim situated in Yreka Mining District in Section 23, Township 48 North, Range 2 East, B.M., Shoshone County, State of Idaho. Patent recorded in Book 60, Deeds, at page 255.

PARCEL 94:

East Midland, Midland, Midland No. 1, Midland No. 3, Midland No. 4, Midland No. 5, Midland No. 6, Midland No. 7, Midland No. 8 and North Midland, M.S. 3108 Patented Mining Claim situated in Yreka Mining District in Section 24, Township 48 North, Range 2 East, B.M., and in Section 19, Township 48 North, Range 3 East, B.M., Shoshone County, State of Idaho. Patent recorded in Book 60, Deeds, at page 319.

PARCEL 95:

Monte Carlo No. 1, Monte Carlo No. 2, Monte Carlo No. 3, Monte Carlo No. 4 and Monte Carlo No. 5, M.S. 3177 Patented Mining Claim situated in Yreka Mining District in Sections 7 and 18, Township 48 North, Range 3 East, B.M., Shoshone County, State of Idaho. Patent recorded in Book 63, Deeds, at page 183.

PARCEL 96:

Long John, M.S. 3214 Patented Mining Claim situated in Yreka Mining District in Section 7, Township 48 North, Range 3 East, B.M., Shoshone County, State of Idaho. Patent recorded in Book 63, Deeds, at page 611.

PARCEL 97:

L-1, M.S. 3214 Patented Mining Claim situated in Yreka Mining District in Section 2, Township 48 North, Range 2 East, B.M., Shoshone County, State of Idaho. Patent recorded in Book 64, Deeds, at page 284.

File No. 630751B	Page 21 of 26	Guarantee Face Page - Exclusions, Conditions and Stipulations
	_	Form 5010500 (7-1-14)

Page 49

PARCEL 98:

Pete, Prominade, Sam and Zeke, M.S. 3389 Patented Mining Claim situated in Yreka Mining District in Section 10, Township 48 North, Range 2 East, B.M., Shoshone County, State of Idaho. Patent recorded in Book 77, Deeds, at page 173.

PARCEL 99:

Battleship Oregon, Charly T., Lucia, Marblehead, Margaret, Nancy B., Olympia and Phil, M.S. 3390 Patented Mining Claims situated in Yreka Mining District in Sections 10 and 14, Township 48 North, Range 2 East, B.M., Shoshone County, State of Idaho. Patent recorded in Book 77, Deeds, at page 338.

PARCEL 100:

Beta, M.S. 3471 Patented Mining Claim situated in Yreka Mining District in Section 13, Township 48 North, Range 2 East, B.M., Shoshone County, State of Idaho. Patent recorded as Instrument No. 168414, records of Shoshone County, State of Idaho.

PARCEL 101:

Spokane Central No. 1, Spokane Central No. 2, Spokane Central No. 3, Spokane Central No. 3 Fr., Spokane Central No. 4 and Spokane Central No. 5, M.S. 3472 North Fork Coeur d'Alene Patented Mining Claim situated in Yreka Mining District in Sections 19, 20 and 29, Township 48 North, Range 3 East, B.M., Shoshone County, State of Idaho. Patents recorded as Instrument No. 179430 and as Instrument No. 219606, records of Shoshone County, State of Idaho.

PARCEL 102:

Anaconda, Apex, Apex no. 2, Apex No. 3, Blue Bird, Blue Grouse, Bob White, Butte, Butte Fraction, Cougar, Galena, Huckleberry No. 2, Leopard, Lynx, MacBenn, Martin, Pheasant, Robbin and Sonora, M.S. 3361 Patented Mining Claims situated in Yreka Mining District in Sections 1 and 2, Township 47 North, Range 2 East, B.M., and in Section 35, Township 48 North, Range 2 East, B.M., Shoshone County, State of Idaho. Patent recorded in Book 76, Deeds, at page 626.

PARCEL 103:

A 1/6 interest only in the Baby, Keystone, Van and Woodrat, M.S. 2856 Patented Mining Claims situated in Yreka Mining District in Section 3, Township 47 North, Range 2 East, B.M., Shoshone County, State of Idaho. Patent recorded in Book 56, Deeds, at page 52.

PARCEL 104:

Evening Star, Evening Star Fraction, Maryland, Monmouth, Oregon, Oregon No. 2 and Silver Chord, M.S. 2274 Patented Mining Claims situated in Yreka Mining District in Section 15, Township 48 North, Range 3 East, B.M., Shoshone County, State of Idaho. Patent recorded in Book 43, Deeds, at page 36.

PARCEL 105:

Spring, M.S. 3298 Patented Mining Claims situated in Yreka Mining District in Section 15, Township 48 North, Range 3 East, B.M., Shoshone County, State of Idaho. Patent recorded in

File No. 630751B	Page 22 of 26	Guarantee Face Page - Exclusions, Conditions and Stipulations
		Form 5010500 (7-1-14)

Book 73, Deeds, at page 394.

PARCEL 106:

Milo Millsite, M.S. 2869 Patented Mining Claims situated in Yreka Mining District in Sections 8 and 17, Township 48 North, Range 3 East, B.M., Shoshone County, State of Idaho. Patent recorded in Book 61, Deeds, at page 111.

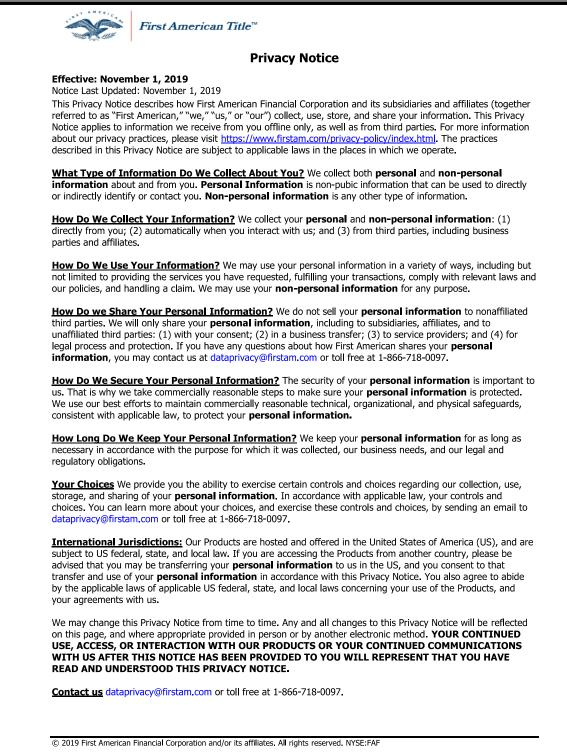
PARCEL 107:

Black Diamond, Carbonate, Enterprise, Enterprise Extension, Gelatin, Giant and Rolling Stone, M.S. 3423 Patented Mining Claims situated in Yreka Mining District in Sections 3 and 10, Township 48 North, Range 3 East, B.M., Shoshone County, State of Idaho.

PARCEL 108:

Chief No. 2 and Sugar, M.S. 2862 Patented Mining Claims situated in Yreka Mining District in Section 11, Township 48 North, Range 2 East, B.M., Shoshone County, State of Idaho. Patent recorded in Book 55, Deeds, at page 585.

File No. 630751B	Page 23 of 26	Guarantee Face Page - Exclusions, Conditions and Stipulations
	_	Form 5010500 (7-1-14)



Page 51



First American Title™

For California Residents

If you are a California resident, you may have certain rights under California law, including but not limited to the California Consumer Privacy Act of 2018 ("CCPA"). All phrases used in this section shall have the same meaning as those phrases are used under California law, including the CCPA.

Right to Know. You have a right to request that we disclose the following information to you: (1) the categories of **personal information** we have collected about or from you; (2) the categories of sources from which the **personal information** was collected; (3) the business or commercial purpose for such collection and/or disclosure of your personal information; (4) the categories of third parties with whom we have shared your **personal information**; and (5) the specific pieces of your **personal information** we have collected. To submit a verified request for this information, go to our online privacy policy at <u>www.firstam.com/privacy-policy</u> to submit a request on your behalf by going to our online policy at <u>www.firstam.com/privacy-policy</u> to by calling toll-free at 1-866-718-0097 and submitting written proof of such authorization to dataprivacy@firstam.com.

<u>Right of Deletion</u>. You also have a right to request that we delete the **personal information** we have collected from you. This right is subject to certain exceptions available under the CCPA and other applicable law. To submit a verified request for deletion, go to our online privacy policy at www.firstam.com/privacy-policy to submit your request or call toll-free at 1-866-718-0097. You may also designate an authorized agent to submit a request on your behalf by going to our online privacy policy at www.firstam.com/privacy-policy to submit your request or by calling toll-free at 1-866-718-0097 and submitting written proof of such authorization to dataprivacy@firstam.com.

Verification Process. For either a request to know or delete, we will verify your identity before responding to your request. To verify your identity, we will generally match the identifying information provided in your request with the information we have on file about you. Depending on the sensitivity of the personal information requested, we may also utilize more stringent verification methods to verify your identity, including but not limited to requesting additional information from you and/or requiring you to sign a declaration under penalty of perjury.

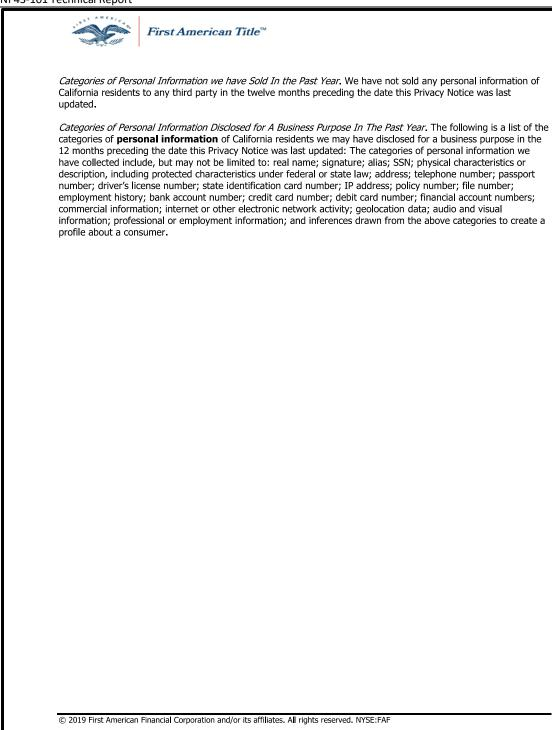
<u>Right to Opt-Out</u>. We do not sell your personal information to third parties, and do not plan to do so in the future.

<u>Right of Non-Discrimination.</u> You have a right to exercise your rights under California law, including under the CCPA, without suffering discrimination. Accordingly, First American will not discriminate against you in any way if you choose to exercise your rights under the CCPA.

Collection Notice. The following is a list of the categories of personal information we may have collected about California residents in the twelve months preceding the date this Privacy Notice was last updated, including the business or commercial purpose for said collection, the categories of sources from which we may have collected the personal information, and the categories of third parties with whom we may have shared the personal information:

Categories of	The categories of personal information we have collected include, but may not be limited to: real name; signature;
Personal	alias; SSN; physical characteristics or description, including protected characteristics under federal or state law;
Information	address; telephone number; passport number; driver's license number; state identification card number; IP address;
Collected	policy number; file number; employment history; bank account number; credit card number; debit card number;
	financial account numbers; commercial information; internet or other electronic network activity; geolocation data;
	audio and visual information; professional or employment information; and inferences drawn from the above categories
	to create a profile about a consumer.
Categories of	Categories of sources from which we've collected personal information include, but may not be limited to: the
Sources	consumer directly; public records; governmental entities; non-affiliated third parties; social medial networks; affiliated
	third parties.
Business	The business purposes for which we've collected personal information include, but may not be limited to:
Purpose for	completing a transaction for our Products; verifying eligibility for employment; facilitating employment; performing
Collection	services on behalf of affiliated and non-affiliated third parties; debugging to identify and repair errors that impair
	existing intended functionality on our Websites, Applications, or Products; protecting against malicious, deceptive,
	fraudulent, or illegal activity.
Categories of	The categories of third parties with whom we've shared personal information include, but may not be limited to:
Third Parties	advertising networks; internet service providers; data analytics providers; service providers; government entities;
Shared	operating systems and platforms; social media networks; non-affiliated third parties; affiliated third parties.

© 2019 First American Financial Corporation and/or its affiliates. All rights reserved. NYSE:FAF



4.1.3 OTHER BUNKER HILL PROPERTY CONSIDERATIONS

Patented mining claims in the State of Idaho do not require permits for underground mining activities to commence on private lands. Other permits associated with underground mining may be required, such as water discharge and site disturbance permits. The water discharge is being handled by the EPA at the existing water treatment plant. The Company expects to take on the water treatment responsibility in the future and obtain an appropriate discharge permit.

The land package included in the lease with an option to purchase between BNKR and PMC includes approximately the same land and mine infrastructure that was transferred to PMC in 1992. Over 90% of surface ownership of patented mining claims not owned by PMC is owned by different landowners. These include: Stimpson Lumber Co.; Riley Creek Lumber Co.; Powder LLC.; Golf LLC.; C & E Tree Farms; and Northern Lands LLC.

Page 54

entered into an administrative settlement agreement and order on consent. Concurrent with this administrative settlement agreement, on March 12, 2018, EPA and DOJ lodged a consent decree with the current owner of the mine, PMC. This settlement package was essential for potential redevelopment and productive use of the mine because it establishes specific limitations on liability for past environmental damage related to CERCLA, also known as the Superfund.

The Settlement Agreement and Order on Consent (the "Settlement") specifically limits BNKR's liability for past environmental damage in exchange for performance of obligations that are described later in the agreement.

The Settlement refers to BNKR as the "Purchaser". In the Settlement, Paragraph II. 5. states:

"In view of the complex nature and significant extent of the work to be performed in connection with the response actions at the Mine and the Site [Bunker Hill Mine], and the risk of claims under CERCLA being asserted against Purchaser as a consequence of Purchaser's activities at the Site pursuant to this Settlement Agreement, one of the purposes of this Settlement Agreement is to resolve, subject to the reservations and limitations contained in Section XVIII ("Reservations of Rights by United States"), any potential liability of Purchaser under CERCLA for the Existing Contamination and Work as defined by Paragraph 10."

In exchange for limitation on BNKR's historical CERCLA-related liabilities, BNKR agreed to be jointly liable for specific obligations so long as its Lease with PMC remains in effect. These obligations extend through potential purchase of Bunker Hill from PMC but would terminate if the lease were to end and no purchase of Bunker Hill by BNKR was executed. The specific obligations include:

"28. Purchaser shall perform, at a minimum, all actions necessary to manage AMD as directed by EPA so as to allow necessary maintenance of and upgrades to the CTP and to avoid damaging or overwhelming the CTP, as described below in Paragraphs 29 through 34 (these actions, collectively, are the "Work to be Performed" by the Purchaser under this Settlement Agreement).

29. In-Mine Diversion System and Mine Pool. Purchaser shall construct an In-Mine Diversion System and manage the mine pool such that diverted flows of Mine Waters, as defined in Paragraph 29.a, will be stored within the mine or discharged at a controlled rate, and not result in uncontrolled discharge to the environment. The following criteria describe the performance criteria to be met.

a. Mine Waters to be Stored: Waters to be stored by Purchaser include all mine water which originate upstream of the Barney Switch within the mine, including the east side (Milo)gravity flows, the west side (Deadwood) gravity flows, and the lower country (Mine Pool) pumped flows.

b. Mine Pool Storage Volume: Purchaser shall provide storage volume using all void space (the mine workings) from a minimum of 30 feet below the sill of 11 Level at the No.2 Raise to the sill of 10 Level at the No.2 Raise.

c. In-Mine Diversion System Construction: Purchaser shall construct a diversion dam system in the Kellogg Tunnel just downstream from the Barney Switch which backs up all Mine Waters into the Barney Vent Raise or other appropriate and approved location. The system shall have the capability to divert a minimum of 7,000 gallons per minute.

c. In-Mine Diversion System Activation: Purchaser shall activate the In- Mine Diversion System under the following circumstances:

(1) For initial compliance inspection: Within 70 days of the Effective Date of this Settlement Agreement, for a duration to be determined and requested by EPA during the initial compliance inspection;

(2) For emergencies: Within 4 hours of notification from EPA, for a duration to be determined and requested by EPA based on the emergency situation, which may occur at any time; and

(3) For CTP or Conveyance Line Maintenance: Within 14 days of notification from EPA, for a duration to be determined and requested by EPA based on the maintenance required.

d. <u>In-Mine Diversion System Operation and Maintenance</u>: Purchaser shall maintain and operate the In-Mine Diversion System until notification from EPA that the system may be decommissioned and removed, in accordance with the following:

(1) The amount of In-Mine Diversion System building materials continuously kept at the diversion structure location shall be sufficient to divert all flows as required by Paragraph 29.a, and to construct the diversion dam to provide the storage capacity required in Paragraph 29.c.

(2) The diversion dam structure, location as described in Paragraph 29.c, and adjoining ditches, are to be kept serviceable and in operable condition at all times for diversion dam construction, operation, and maintenance.

(3) The entire In-Mine Diversion conveyance system (e.g. Barney Vent Raise or other appropriate and approved location) shall be inspected a minimum of twice per year, and more frequently if there are concerns regarding its ability to convey the capacity required in Paragraph 29.c. Purchaser shall develop and maintain a written report of each inspection, and shall provide it to EPA upon request.

(4) The In-Mine Diversion conveyance system shall be cleaned, by hydraulic flushing or other means as necessary, at least once per year, and more frequently if needed to provide the capacity required in Paragraph 29.c. Purchaser shall inform EPA within 7days of completing each cleaning.

(5) Written diversion dam construction procedures and In-Mine Diversion System operation and maintenance procedures are to be developed and posted near the diversion dam structure location within 70 days of the Effective Date of this Settlement Agreement which provide sufficient detail for diversion dam construction, and system operation and maintenance by all crew members. The written diversion dam construction procedures and system operation and maintenance procedures shall be periodically updated as needed. Purchaser shall provide the written procedures to EPA upon request.

(6) Diversion dam construction procedures and system operation and maintenance procedures required by Paragraph 29.e(5) shall be periodically practiced, at least once per year, or more frequently as needed to ensure the required diversion response time can be met. Purchaser shall inform EPA a minimum of 7 days prior to each diversion dam construction practice.

30. Kellogg Portal Contingency Diversion System. Purchaser shall obtain and store a sufficient quantity of sandbags or other appropriate materials near the entrance to the Kellogg Tunnel with the designated purpose of containing, damming, and/or rerouting any flows into the Kellogg Tunnel ditch, in order to prevent any overland flow outside the ditch.

a. <u>Waters to be diverted</u>: All mine waters that are not contained within the Kellogg Tunnel ditch that are either within the Kellogg Tunnel or outside of the Kellogg Tunnel in the mine yard.

b. <u>Continency Diversion System Materials</u>: Sandbags or other materials that could be easily transported and assembled to route mine water back to the ditch in an emergency situation.

c. Contingency Diversion System Activation:

(1) Obtain materials: Within 90 days of the Effective Date of this Settlement Agreement.

(2) Deployment of Contingency Diversion System: Within 1 hour of the first indication, or when the Purchaser knowns or should know, of Mine water flowing outside of the Kellogg Tunnel ditch, regardless of cause.

d. <u>Continency Diversion System Operation and Maintenance</u>: Purchaser shall maintain and operate the Contingency Diversion System until notification from EPA that the system may be decommissioned and removed, in accordance with the following:

(1) The amount of Contingency Diversion System building materials continuously kept shall be sufficient to divert all flows as required by Paragraph 30.a, and shall be deployed in accordance with Paragraph 30.c to control flows during high flow events or to respond to emergencies.

(2) The Contingency Diversion System storage location and materials are to be kept serviceable and in operable condition at all times for Contingency Diversion System construction and operation.

(3) Written Contingency Diversion System construction procedures are to be developed and posted near the diversion system materials storage location within 90 days of the Effective Date of this Settlement Agreement. Construction procedures shall provide sufficient detail for diversion system construction by all crew members. The construction procedures shall be periodically updated as needed. Purchaser shall provide the construction procedures to EPA upon request.

(4) Contingency Diversion system procedures are to be periodically practiced, at least once per year, or more frequently as needed, to ensure the required diversion response times in Paragraph 30.c can be met. Purchaser shall inform EPA a minimum of 7 days prior to each Contingency Diversion System construction practice.

31. Reed Landing Flood Control Project Operations and Maintenance.

(a) Purchaser shall conduct operations and maintenance in accordance with the Reed Landing Flood Control Project Operations and Maintenance Manual ("O&M Manual"), attached as Appendix 4 to this Settlement Agreement.

(b) Purchaser shall conduct inspections of the Reed Landing Flood Control Project in accordance with the frequency described in the O&M Manual, fill out the Inspection Checklist for each inspection, and provide a copy of the completed checklist to EPA and the State upon request.

(c) Purchaser shall remove snow and take any other necessary steps to maintain access roads to provide for safe access to the Reed Landing Project area year-round.

32. Management mine wastes, including existing piles of waste around the Mine boundaries (i.e., the slope north of the wash building and south of the City of Kellogg offices) to prevent a release of such waste into the environment.

33. Purchaser shall obtain an NPDES permit for its discharge of AMD and any other Mine-related discharges within five years of the Effective Date. Until such time, Purchaser shall continue to convey AMD to the CTP for treatment. EPA may approve the conveyance of other Mine-related discharges to the CTP for treatment during the initial five-year period. By the end of the five-year period, Purchaser shall treat all AMD and Mine-related discharges pursuant to an EPA approved treatment option and in compliance with Section 402 of the Clean Water Act, 33 U.S.C.§1342. Treatment options may include:

- (a) Entering a lease agreement with EPA providing for Purchaser to lease and operate the CTP;
- (b) Purchasing and operating the CTP; or
- (c) Constructing and operating a treatment plant.

35. Inspections.

(a) EPA may require an inspection of the In-Mine Diversion System following its initial construction pursuant to Paragraph 29(d)(1) to determine compliance with the requirements of Paragraph 29.

(b) EPA may have an on-site presence during the Work to be Performed. At EPA's request, the Purchaser or Purchaser's designee shall accompany EPA for inspections during the Work to be Performed.

(c) Purchaser shall provide specialty personal protective equipment needed for EPA personnel, transportation, and an escort for any oversight officials to perform their oversight and/or inspection duties within the mine.

(d) Upon notification by EPA of any deficiencies during the Work to be Performed on any component, Purchaser shall take all necessary steps to correct the deficiencies and/or bring the Work to be Performed into compliance. If applicable, Purchaser shall comply with any schedule provided by EPA in its notice of deficiency.

36. Emergency Response and Reporting. The reporting requirements under this Paragraph are in addition to the reporting required by CERCLA §103 and/or the Emergency Planning and Community Right-to-Know Act ("EPCRA") §304.

(a) If any incident occurs during performance of the Work to Be Performed that causes or threatens to cause a release of Waste Material on, at, or from the Mine and that either constitutes an emergency situation or that may present an immediate threat to public health or welfare or the environment, Purchaser shall:(1)immediately take all appropriate action to prevent, abate, or minimize such release or threat of release;(2)immediately notify the authorized EPA officer, as specified in Paragraph 36.c,orally;and(3) take such actions in consultation with the authorized EPA officer.

(b) Upon the occurrence of any incident during performance of the Work to be Performed that Purchaser is required to report pursuant to Section 103 of CERCLA, 42U.S.C.§9603, or Section 304 of EPCRA, 42U.S.C.§11004, Purchaser shall also immediately notify the authorized EPA officer orally.

(c) The "authorized EPA officer" for purposes of immediate oral notifications and consultationsunderParagraphs36.aand 36.b is the EPA RPM, or the EPA Emergency Response Unit, Region 10 at 206-553-1263 (if the RPM is not available).

(d) For any incident covered by Paragraphs 29.a and 29.b, Purchaser shall:(1) within 14 days after the onset of such incident, submit a report to EPA describing the actions or incidents that occurred and the measures taken, and to be taken, in response thereto; and (2) within 30 days after the conclusion of such incident, submit a written report to EPA describing all actions taken in response to such incident.

37. Purchaser shall perform all actions required by this Settlement Agreement in accordance with all applicable local, state, and federal laws and regulations, except as provided in Section 121 (e) of CERCLA, 42 U.S.C. §962 (e), and 40 C.F.R. §§300.400(e). All on-Site actions required pursuant to this Settlement Agreement shall attain applicable or relevant and appropriate requirements ("ARARs") under federal environmental or state environmental or facility siting laws as set forth in the 1992 Record of Decision and the 2001 Record of Decision Amendment referenced in Paragraph 20 above.

X. PAYMENT

38. For so long as the Purchaser leases, owns, and/or occupies the Mine, Purchaser shall pay on behalf of PMC, as a portion of the purchase price, and in satisfaction of EPA's claim for cost recovery against PMC as set forth in the Complaint filed by the United States on March 17, 2004 in the United States District Court for the District of Idaho (2:04-cv-00126), to EPA \$20,000,000 in accordance with the following payment schedule:

Date	Amount	
Within 30 days of the Effective Date	\$1,000,000	
November 1, 2018	\$2,000,000	
November 1, 2019	\$3,000,000	
November 1, 2020	\$3,000,000	
November 1, 2021	\$3,000,000	
November 1, 2022	\$3,000,000	
November 1, 2023	\$3,000,000	
November 1, 2024	\$2,000,000	

Purchaser shall make such payments for each year in which Purchaser leases, owns, and/or occupies the Mine on or after July 1. Purchaser's liability for such payments shall not extend to any year in which Purchaser no longer leases, owns, and/or occupies the Mine after July 1.

39. Purchaser shall additionally pay EPA for water treatment costs incurred at the Central Treatment Plant("CTP") from December 1,2017 onward in semi-annual installments of \$480,000 beginning within 30 days of the Effective Date and then every six months after December 1, 2017, for so long as Purchaser leases, owns, and/or occupies the Mine. Payments made toward water treatment and actual costs incurred will be reconciled annually. EPA will send written notification to Purchaser annually to reconcile costs paid with actual costs incurred, along with a bill for any owed costs, as appropriate. Payment of any owed costs as indicated in such notification and bill shall be paid 30 days after the date of such bill. The requirement in this Paragraph shall continue until the Purchaser finds alternative means to treat the water. "

These constitute the current environmental obligations and responsibilities of BNKR related to Bunker Hill mine site.

4.2.1 HISTORY OF SUPERFUND LIABILITIES

In 1983, Bunker Hill Mine was included in the 21-square mile box (the "Site") listed on the Environmental Protection Agency's National Priorities List as a Superfund Site. In 1992, PMC purchased a portion of the Site, which includes underground workings, mineral rights, and much of the land surface above the Mine, from Bunker Limited Partnership. PMC did not purchase the entire Complex nor the Central Treatment Plant ("CTP") that was constructed by Gulf Resources in 1974 and operated until the sale of Bunker Hill to BLP.

At the time of purchase, PMC assumed liability for Bunker Hill Mine for environmental response costs and any claims under the Comprehensive Environmental Response, Compensation, and Liability Act ("CERCLA"), also known as Superfund.

In November 1994, Federal and State governments assumed operation of the CTP for ongoing treatment of Acid Mine Drainage.

Two years after PMC purchased Bunker Hill Mine, in 1994, EPA issued a Unilateral Administrative Order ("UAO") to PMC directing PMC to meet three main obligations related to Bunker Hill Mine effluent and water management in and around the mine site. These included:

• Keeping the mine pool (flooded workings within the mine) pumped to an elevation below the level of the South Fork of the Coeur d'Alene River (at or below Level 11 of the Mine)

- To convey mine water to the EPA's Central Treatment Plant for treatment unless an alternative form of treatment was approved,
- Provide for emergency mine water storage within the mine.

In 2017, EPA issued an additional UAO to PMC directing PMC to:

- Control mine water flows to the CTP during needed upgrades at the CTP
- In high flow periods, to conduct operation and maintenance of the Reed Landing Flood Control Project,
- To file an environmental covenant on a portion of the Mine property regarding access and operation and maintenance,
- Allowing PMC to fill the mine pool to Level 10 during specific events.

EPA has incurred costs in operating the CTP, which treats the approximately 1,300 to 1,400 gallons-per-minute of acid mine drainage released from the mine on an ongoing daily basis.

The consent decree of 2018 and administrative settlement agreement, mentioned above, embody a settlement package involving PMC, BHMC, and the United States at the Bunker Hill Mining and Metallurgical Superfund Site. The consent decree and administrative settlement agreement work in tandem. The consent decree specifically incorporates the administrative settlement agreement, which will be appended to the consent decree, and which resolves PMC's past costs liability through BHMC, the lessee and potential purchaser of the Mine. In the event that BHMC does not purchase the Mine, PMC remains liable for all unpaid past and future EPA response costs.

4.3 OBSERVATIONS

To the extent known, the Author knows of no other royalties, back-in rights, payments or other agreements and encumbrances to which the property is subject.

The Author knows of no other environmental liabilities to which the Property is subject

The Author is unaware of any other permits that must be acquired to conduct work on the Property.

The Author knows of no other significant factors and risks that may affect access, title, or the right or ability to perform work on the Property.

5 ACCESSIBILITY, CLIMATE, LOCAL RESOURCES, INFRASTRUCTURE AND PHYSIOGRAPHY

The Bunker Hill Mine Project is located at Kellogg, Idaho within the Coeur d'Alene mining district, Shoshone County, Idaho. The area is accessed from Spokane, Washington via Interstate 90 east, to the 50 exit. Access to the Kellogg Tunnel is via McKinley Avenue, a public road, then using the Bunker Mine road to the Kellogg tunnel entrance.

The Bunker Hill Mine Project is in a sub-alpine area with average annual rainfall of approximately 25 inches (635 mm) and average annual snowfall of approximately 1,220 mm). Summers are generally dry and warm while winter can bring heavy accumulations of snow in the mountains. The climate is favorable for year-round mining operations.

The closest major airports to the Bunker Hill Mine Project are in Spokane, Washington, 32 miles (51.5 km) west of Coeur d'Alene on I-90 and Missoula, Montana, 108 miles (174 km) east of Lookout Pass on I-90. Necessary supplies, equipment, and services to carry out exploration and mine development projects are available in Kellogg, Wallace, Mullan, Coeur d'Alene, and Wardner, Idaho, as well as Spokane, Washington. A trained mining workforce is available in the above-mentioned communities.

6 HISTORY

The Bunker Hill Mine is one of the most storied base metal and silver mines in American history. Initial discovery and development of the property began in 1885, and from that time until the mine closed for the final time in 1991 total production from the mine totaled 42.77 million tons at an average grade of 8.43% Pb, 3.52 oz Ag/ton and 4.52% Zn. Through its history the area encompassing the Bunker Hill mine accounts for nearly 42% of the total lead, 41% of the zinc and 15% of the silver production in the Coeur d'Alene Mining District. Only the Sunshine and Galena mines have produced more silver. Over this long history, over 40 separate mineralized zones were exploited at the Bunker Hill mining complex.

6.1 DISCOVERY AND HISTORICAL OWNERSHIP

Discovery of Bunker Hill occurred in the summer of 1885 when Noah Kellogg, a prospector from Murray Idaho, discovered the Bunker Hill outcrop. Through a series of partnerships and sales, The Bunker Hill and Sullivan Mining and Concentrating Company was incorporated in July of 1887. Operations focused on the upper levels easily accessed by means of surface portals. Mined material was transported by aerial tramway to the mill site in Kellogg. By 1893 mining had progressed to the creek level near Wardner, ID where it became evident that continued operations would require a significant investment to access down dip extension to mineralized veins and bedding. Work began on the eponymous Kellogg Tunnel during 1893 which was completed in 1902. The tunnel provided access to the 9-Level (2,406 msl) of the mine which became the main area of operations for the mining operation. A series of shafts provided access down-dip where exploitation of the resource reached the 28-Level (-1,200 msl). The company began public trading in 1905. In 1912 construction of a lead smelter commenced which became operational five years later in 1917 followed by an electrolytic zinc smelter in 1927. In 1956 the corporate name was shortened to The Bunker Hill Company where operations continued until 1968 when, as result of a hostile merger, the Bunker Hill Company became a wholly-owned subsidiary of Gulf Resources and Chemical Corporation.

In 1981 a decline in metal prices led to a slow-down in operations at the mine and resulted in significant lay-offs. Continued uncertainty about metal prices, the unlikelihood of winning wage rollbacks from labour, and increasingly stringent environmental regulations contributed to Gulf Resources' decision in August 1981 to close its Bunker Hill operations and put the company up for sale. In 1982 the company was sold to the Bunker Limited Partnership. BLP reopened the mine while keeping the lead and zinc operations closed. The mine operated from 1988 to 1991 at which point BLP filed for bankruptcy. On May 1, 1992, mineral rights were transferred to Robert Hopper, owner of Placer Mining Co., of Bellevue, Washington.

On August 28, 2017, Bunker Hill Mining entered into a definitive agreement with Placer Mining Corp. on a lease with an option to purchase the Bunker Hill Mine. As of the date of this Technical Report the agreement has been modified and extended through August 2022. The agreement includes mining claims, surface rights, fee parcels, mineral interests, existing infrastructure, machinery and buildings at the Kellogg Tunnel portal in Milo Gulch, or anywhere underground at the Bunker Hill Mine Complex; except exclusions of the Machine Shop Building and Parcel, unprocessed mineralization on deck and residual lead/zinc mineralization mined and broken, but not removed from the Bunker Hill Mine. The lease period can be extended by a further 12 months at the Company's discretion. During the term of the lease, the Company must make US\$60,000 monthly mining lease payments. Bunker Hill Mining has an option to purchase the Bunker Assets at any time before the end of the lease for \$11M (\$5.9 cash, \$M4.9 stock). There are no other royalties or other encumbrances in the modified lease terms.

6.2 HISTORIC OPERATIONS

The Bunker Hill lode, in Milo Gulch, was discovered by prospector Noah S. Kellogg on September 9, 1885. Legend has it that Kellogg's wandering burro found the mineralized outcrop. Grubstaking a prospector was common in the early days of the Coeur d'Alene Mining District and it was under these arrangements that local Murray merchants John T. Cooper and Origin O. Peck outfitted Noah Kellogg when he set out to look for gold up the South Fork of the Coeur d'Alene River in August of 1885.

Soon after the discovery, the partners entered into an agreement with Jim Wardner whereby he secured capital for development of the mine and construction of a mill. After negotiating a contract with Selby Smelting Company to treat the process plant product, Wardner was able to interest a syndicate who organized the Helena Concentrating Co. This company built the first process plant on the Sullivan side of the gulch in July of 1886.

In 1887 Simeon Gannet Reed purchased the claims and process plant for a total of \$750,000 and, in partnership with Martin Winch and Noah Kellogg, incorporated the Bunker Hill and Sullivan Mining and Concentrating Company. The financial headquarters of the company was transferred to San Francisco in September 1891. The Oregon corporation was dissolved on March 24, 1924, and the company was reincorporated in Delaware. In 1956 that the name was shortened to The Bunker Hill Company.

As the mine production increased, a process plant of larger capacity was needed, and in 1891 a 400 ton (363 tonne) per day process plant was built in the main valley below the confluence of Milo Creek with the South Fork of the Coeur d'Alene River. To transport mineralization to the process plant, an aerial tramway, with a horizontal length of 10,000 ft (3,048 m), was constructed from Wardner. This tramway served to transport all mine mineralization until the two-mile (3.2 km) Kellogg Tunnel was completed in 1902. In 1898 the Bunker Hill and Sullivan Mining and Concentrating Co. and the Alaska Treadwell Company each purchased 31.34 percent of the stock of the Tacoma Smelter on Puget Sound, rehabilitated the plant, and thereby provided a facility for smelting. When the smelter closed its lead plant in 1912, lead from the Bunker Hill Mine was shipped to Selby, California, and East Helena, Montana for processing. In 1916 the company began the construction of a lead smelter at Kellogg which went into operation in July 1917.

The Kellogg Tunnel, started in 1893 and completed in 1902, permitted exploration work to take place on the tunnel level and the intervening ground between the tunnel and the surface. This resulted in the opening up of the Carey and July stopes on the 7th and 8th levels and the March stope on the tunnel or No. 9 level. These were three of the highest grade and most productive stopes in the history of the mine.

At Kellogg, the company operated the Bunker Hill Lead-Zinc-Silver Mine and the Crescent Silver-Copper Mine, a lead smelter and refinery, electrolytic zinc reduction plant, cadmium plant, zinc fuming plant, sulfuric acid plant and a phosphoric acid plant. Historically, the Bunker Hill Mining Company accurately recorded the production grades from individual mining areas. In the early mine life, a portion of the mining was carried out by contractors or "leasers" who were paid for the mineral content of the mineralization shipped to the process plant by sampling each carload of mineralization shipped. Accurate records of their production are documented and represent the grade of mineralization shipped for processing.

Pre-development exploration drilling and assaying was limited the early years of production and accelerated later in the mine's life with a total sum of over 3500 drill holes representing over 200,000 feet of drilling. Early exploration was primarily done by exploratory drifting and cross-cutting. Over the course of several years in the late 1970s, a dedicated team of geologists conducted ground-breaking research on the mineralized controls of the veins. The research for the first time defined distinct stratigraphic horizons in the upper Revett formation that could be correlated and mapped over distances of thousands of feet. The 1970s research ended shortly before the mine closed, and the new concepts were never fully applied to exploration.

6.3 PAST PRODUCTION

Total production from the past-producing Bunker Hill Mine from 1885 through 1981 is 35,779,448 tons (32,458,578.5 t) grading 8.76% lead, 3.67% zinc and 4.52 oz/ton (155 g/t) silver (Meyer and Springer 1985, Bingham 1985).

The largest individual zones include the March with 4,735,795 tons (4,296,242 tonnes) grading 12.03% lead, 2.25% zinc and 5.22 oz/ton (179 g/t) silver, and the Emery with 3,744,798 tons (3,397,224.5 tonnes) grading 10.31% lead, 3.86% zinc and 6.17 oz/ton (211.5 g/t) silver (Meyer and Springer 1985).

The highest grade Silver zones include the Caledonia mine with 263,182 tons grading 12.6% lead and 30.75 oz/ton silver, the Senator Stewart mine with 1,014,814 tons grading 7.9% lead and 6.34 oz/ton Silver, the J-Vein with 1,130,414 tons grading 9.8% lead and 7.59 oz/ton Silver, and the Truman-Ike vein with 1,861,295 tons grading 10.31% lead and 7.47 ox/ ton Silver.

These historical production figures do not include production from the 18-month period when the mine was re-opened between 1989 and 1991.

Following its discovery in 1885, the Bunker Hill Mine operated continuously until 1981, except in times of labor stoppages. The mine was also operated from 1989 until January 1991 by the Bunker Limited Partnership.

During the mine operations, production came from 15 or more separate deposits mined over a vertical range of 4,800 ft (1,463 m) from 3,200 ft (975 m) above sea level to 1,600 ft (488 m) below sea level (Figure 6.1). The main entry was through the Kellogg Tunnel at 2,400 ft (732 m) elevation, (on nine level) and access to deposits below that level was by means of three major inclined shafts and other auxiliary inclines. In total, well over 100 miles (161 km) of major horizontal openings were maintained, as well as six miles (9.7 km) of shafts and raises.

Table 6-1 Mine Production by Zone

	Table 6-1 Willie Produc	tion by zone			
	Final Year of				
Mineral Zone	Production	Tons Mined	Pb %	Ag opt	Zn %
Emery	1981	3,744,798	10.31	6.17	3.86
Truman - Ike	1967	1,861,295	9.79	7.47	2.10
Mac	1981	1,226,038	9.58	5.34	4.39
Roger (Pb)	1980	253,511	8.20	3.56	3.09
Shea	1981	2,088,383	7.31	4.27	3.55
Tallon	1980	1,270,295	2.13	1.06	7.71
Veral	1975	357,765	8.86	4.81	0.43
Pate	1967	322,271	9.42	4.36	6.80
Miscellaneous	1900	388,060	8.72	4.85	3.25
Tony	1979	362,393	1.94	1.24	9.72
South Chance	1980	7,175	3.41	1.85	1.77
Orr	1981	323,359	5.91	2.87	2.24
Forrest	1963	9,273	2.41	1.01	0.43
Francis	1981	972,315	11.84	5.68	4.47
FW Francis	1981	117,604	8.20	4.47	1.56
J	1980	1,130,434	9.88	7.59	0.59
Rosco	1981	563,340	1.60	1.24	5.93
Brown	1981	80,846	1.33	1.00	5.35
New Landers	1981	78,347	2.25	1.30	3.21
S. Tallon	1981	426,694	0.98	0.63	4.42
Barr	1981	254,016	8.50	3.76	0.88
Frank	1973	6,006	1.00	0.71	1.23
Jersey	1973	26,333	5.88	2.61	0.42
Towers	1901	636,033	13.26	5.44	2.46
Newgard	1975	1,204,015	1.27	0.72	3.10
Small Hopes	1980	825,634	2.46	1.61	2.98
Motor	1900	30,191	5.77	2.71	1.60
Dobbins	1976	429,656	12.05	4.64	3.09
Atkins	1970	245,323	3.44	2.06	5.49
Dull	1901	191	1.12	1.37	3.90
Guy	1946	99,105	3.76	1.84	14.26
Quill	1940	388,462	2.26	1.34	4.32
Henry	1901	35,172	7.83	5.08	1.90
Steve	1975	18,884	1.90	1.01	8.45
Roger (2n)	1981	665,549	2.64	1.50	7.24
Stanley	1979	1,891,285	7.80	3.30	9.23
March	1936	4,735,765	12.03	5.22	2.25
Dobbins Cave	1953	22,705	2.17	0.85	0.63
	1953				
Guy Cave		1,039,020	0.93	0.40	1.94
-9 Level Miscellaneous Pb	1970	2,725,251	12.80	5.99	2.62
+3 Level Mise Pb	1914	917,940	12.90	6.19 5.19	1.04
4 Level Mi sc Pb	1917	350,191	10.57	5.18	1.55
5 Level Mi sc Pb	1919	600,573	10.82	5.62	1.57
6 Level Mi sc Pb	1943	580,676	11.20	5.52	2.26
7 Level Mi sc Pb	1926	478,687	11.34	4.21	1.69
8 Level Mi sc Pb	1942	1,849,625	12.38	5.44	4.90
9 Level Mi sc. Pb	1922	135,042	13.61	6.10	2.60
Miscellaneous (Zn)	1968	44	0.19	0.32	0.54
Miscellaneous [Pb-Zn)	1958	1,560	3.70	2.20	1.40
Andy	1970	22,318	1.16	0.92	6.35
Total Mine Production		35,799,448	8.84	4.55	3.66

6.4 HISTORIC MINING AT BUNKER HILL

The primary access to the Bunker Hill Mine is the 10,000-foot (3,048 m) Kellogg Tunnel at the 9 Level elevation. The shaft extends down to the 31 level with the 29 level being the deepest developed level. The 29 level is 4,000 ft (1,220 m) below the Kellogg Tunnel. Over the 100 years of production, various mining methods have been used at the past producing Bunker Hill Mine. These include:

- Square set cut and fill;
- Captive cut and fill with classified mine tailings as backfill (below 8 Level only);
- Shrinkage mining without backfill (above 8 Level);
- Sub-level blast hole (Long hole) mining;
- Sub-level caving (Guy Cave)

Square-set cut and fill was likely the original mining method from the 1880s. The veins were mined with sets of timbers used as ground support which were then buried by sand fill pumped down from the surface. After backfilling, the next level above the sand was mined. The broken material was slushed to chutes where it dropped into passes to the level below. In other areas, a pillar mining method was used. Instead of timber as support, rib pillars were established. Sand fill was pumped in to provide the floor for the next cut. As the material was blasted, compressed air operated mucking machines transported it to a chute in the stope where it dropped into a pass to the lower level.

In the upper areas of the mine, sub-level blasthole stoping was used. Trackless equipment was used to cut levels at 40 foot (12.2 m) spacing. Long holes were drilled in the pillars between levels. The holes were blasted, allowing the material to fall to the bottom of the stope, where it was scooped by LHDs, which, depending on the area of the mine, either transported it to passes connected to the mine rail haulage system or place it on trucks for transport directly to the surface.

For mining areas above the Kellogg Tunnel, broken material was hauled by trackless equipment to one of two central passes which stored the material until it could be chute loaded into the main track haulage system operating in the Kellogg Tunnel.

For mining areas below the Kellogg Tunnel, trains powered by battery locomotives transported the material to bins located at the inclined hoisting shaft. In the shaft, skips were loaded and hoisted to skip dumps located above the Kellogg Tunnel level where the material was dumped into two large concrete bins until it could be chute loaded into the main track haulage system operating in the Kellogg Tunnel. Drawn from these storage areas by gravity, the material was chute loaded into 22 car trains pulled by 15-ton diesel locomotive and trammed two miles (3.2 km) to the surface process plant bins. The material was then processed by the Bunker Hill process plant to produce concentrates.

After 1970, diesel-powered equipment was utilized in parts of the lower mine to improve productivity and access to selected areas. In 1972, major production was resumed using bulk mining methods in the upper mine (above 9 Level), the portion above the Kellogg Tunnel, which had not been worked since the 1930s. The upper mine was partially mechanized with diesel equipment. This area of the mine produced approximately 7,000 tons (6,350 tonnes) per week (45% of total mine production) through April 1977. The upper mine was then placed on a care and maintenance basis pending improvement in the zinc market. Some production was obtained from the upper mine in the period 1978 to 1981 by extracting previously broken mineralization.

Following a 1977 strike, the lower mine resumed operations at a production rate of approximately 9,000 tons (8,165 tonnes) per week. Through April 1977, the flotation process plant operated on a three-shift basis, seven days a week, at approximately its full capacity milling rate of 2,300 tons (2,087 tonnes) per day. The concentrates produced were transported to Bunker Hill Mining Company's lead smelter and zinc plant by railway.

The Mine and Smelter Complex were closed in 1981 as result of weak commodity prices, failure to renew labor contract, and increased environmental regulation. The Bunker Hill Lead Smelter, Electrolytic Zinc Plant and historic milling facilities were demolished about 25 years ago, and the area became part of the "National Priority List" for cleanup under EPA regulations, thereby pausing development of the Bunker Hill Mine for over 30 years. All of the cleanup of the old smelter, zinc plant, and associated sites has now been completed.

The Bunker Hill Mine main level is the nine level and is connected to the surface by the Kellogg Tunnel. Three major inclined shafts with associated hoists and hoistrooms are located on the nine level. These are the No. 1 shaft, which was used for primary muck hoisting for all locations below the nine level; the No. 2 shaft, which was a primary shaft for men and materials in the main part of the mine; and the No. 3 Shaft, which was used for men and materials hoisting for development in the northwest part of the mine. The Company believes that all three shafts remain in a condition that they are repairable and

can be bought back into good working order and is in the process of beginning the engineering work to evaluate the strategic optionality of this infrastructure.

The water level in the mine is held at approximately the 11 level of the mine, 400 ft (122 m) below the nine level. The mine was historically developed to the 29 level, although the 27 level was the last major level that underwent significant development and past mining.

6.5 HISTORIC DRILLING

Over the 100-year history of active operations at Bunker Hill over 3,500 drill holes were drilled, logged and assayed. The first drillhole was drilled on the 5 level in 1889. All drill hole information including assays, lithology, and structure was recorded in hand written drill logs. Bunker Hill has painstakingly digitized the entire body of historic drill hole data and created a digital drill hole database. During the digitization process a collection of assay pulps was located and able to be associated with a subset of the historic drill holes. These pulps were re-assayed and compared to the historic assay data to verify the accuracy of the assay information.

6.6 HISTORIC RESERVES

Mining operations ceased in January 1991. There were still reserves in the ground that are now considered Historic Reserve estimated as define by NI 43-101. The reserves were categorized using categories other than those set out in NI 43-101. Reserves were categorized as Proven Reserves, Probable Reserves, Possible Reserves and Drill-Indicated Reserves. The main difference between the Historic Reserve classifications and NI 43-101 classifications is that NI 43-101 reserves are based on the conversion of resources to reserves. Historically, US mining operations such as Bunker Hill never classified resources.

Proven Reserves. Mineralization is Proven when it has been so exposed by development that its existence as to tonnage and tenor is of a high degree of certainty. A block developed and sampled on two or more sides in which continuity is established to the satisfaction of the mine's technical staff will be considered proven. Similarly, a block developed and sampled on one side as by horizontal or vertical development through which continuity can be established, will be considered proven for a distance of 50 feet (15.25 m) from that development.

Probable Reserves. Mineralization is assigned to the Probable category when its continuity can be reasonably projected beyond the proven classification boundary. A Probable block extends between Proven blocks provided the distance between them does not exceed 100 feet (30.5 m). For a block developed on one side as by horizontal or vertical development and/or close spaced diamond drilling, the total of Proven and Probable mineralization will not exceed 100 feet (30.5 m).

Possible Reserves. Mineralization is considered to be in the Possible category when its continuity can be reasonably expected to extend beyond the Probable boundary. A Possible block extends between Probable boundaries provided the distance between Probable Blocks does not exceed 200 feet (61 m). For a block developed on one side as by horizontal or vertical development and/or close spaced diamond drilling, the total of Proven, Probable and Possible will not exceed 200 feet (61 m) from the sampled development.

Meyer (1990) included mineralized material in the Historic Reserve Estimates on the basis of a cut-off equivalent to the production cost of mining. This was established at \$23.00 per ton for material mined below the nine level. For material mined above the nine level the production cost was set at \$20.00 per ton. Metals prices used were \$0.40 / lb. for lead, \$5.00/oz for silver and \$0.65/lb for zinc. Net smelter values were calculated for the three metals using the then current metallurgical recoveries and net smelter payable values. Meyer's (1990, 1991) historic resources were calculated by the following method: Volumes (and subsequent tonnage) were calculated by vertical projection from level plans of mined out areas. Grades were calculated by averaging the grades on the stope assay map from which the projections were made. The Bunker Hill Mine was an active mine at the time of Meyer's estimations and the procedures used were consistent with mineralization estimates made in other similar operations.

Meyer (1990) has reported on the historical reserve estimate for the Bunker Hill Mine as of July 1, 1990. Meyer's (1990) report estimated that historical proven and probable "reserves" totaled 8,266,430 tons (7,499,181 tonnes) grading 2.13% lead, 1.12 oz/ton (38.4 g/t) silver and 4.73% zinc. Possible "reserves" totaled 2,588,081 tons (2,347,868 tonnes) grading 2.55% lead, 1.39 oz/ton (47.7 g/t) silver and 4.48% zinc. The possible "reserves" included drill indicated material at the Quill and Guy Cave zones.

Meyer (1991) has estimated the historical reserves on for the Bunker Hill Mine as of January 1, 1991. Meyer's (1991) report estimated that historical proven and probable "reserves" totaled 5,421,387 tons (4,918,200 tonnes) grading 2.46% lead, 1.37 oz/ton (47.0 g/t) silver and 5.17% zinc. Possible "reserves" totaled 3,719,722 tons (3,374,475 tonnes) grading 2.20%

lead, 1.17 oz/ton (40.1 g/t) silver and 4.94% zinc. The possible "reserves" included drill indicated material at the Quill and Guy Cave zones.

Note: RDA has recommended, and BNKR implemented a work program to verify a portion of the historical reserve estimate as current Mineral Resources. However, the reader is cautioned that BNKR is not treating this historical estimate as either a mineral resource or mineral reserves.

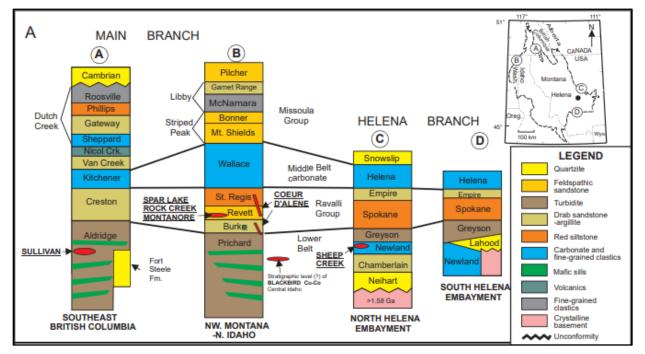
7 GEOLOGICAL SETTING AND MINERALIZATION

7.1 REGIONAL GEOLOGY

7.1.1 REGION STRATIGRAPHY

The Northern Idaho Panhandle Region in which the Bunker Hill Property is located is underlain by the Middle Proterozoicaged Belt-Purcell Supergroup of fine-grained, dominantly siliciclastic sedimentary rocks which extends from western Montana (locally named the Belt Supergroup) to southern British Columbia (Locally named the Purcell Supergroup) and is collectively over 23,000 feet in total stratigraphic thickness. The Belt-Purcell Supergroup comprises, from oldest to youngest:

- Black, pyritic argillites of the Pritchard formation, up to 13,100 ft thick.
- Quartzites, siltite, and argillites of the Ravalli Group, subdivided into the Burke, Revett and St. Regis formations, up to 8,200 ft total thickness. The Revett formation is the almost exclusive host unit to mineralization at Bunker Hill.
- Shallow-water dolomitic quartzites and arenaceous dolomites of the Middle Belt Carbonate Group, up to 6,560 ft thick.



• Interbedded quartzites and argillites of the Missoula Group, up to 1,640 ft thick.

Figure 7-1 Stratigraphic section of Belt-Purcell Supergroup across northern Idaho and western Montana. Mineral deposits noted in red at stratigraphic position of host rocks (from Lyndon, 2007).

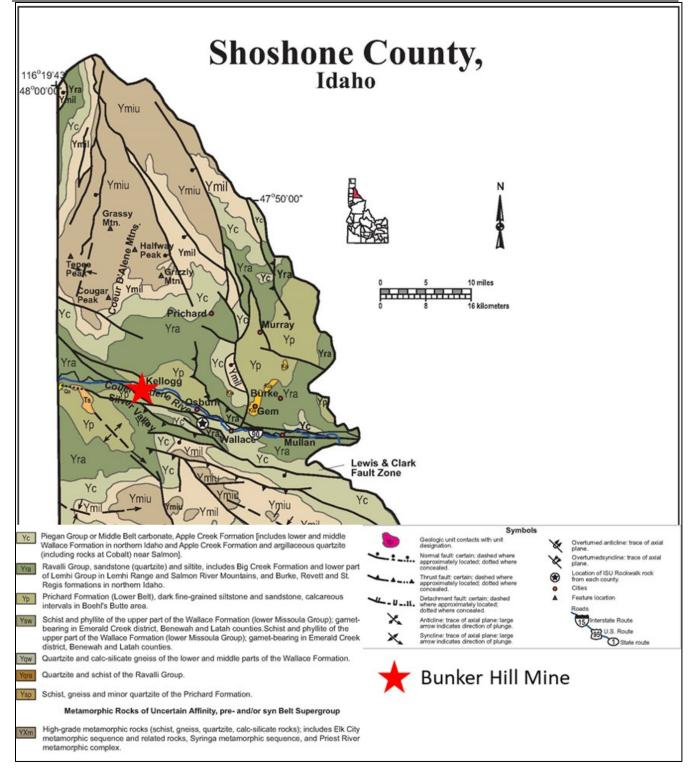


Figure 7-2 Geologic map of Shoshone County, clipped and centered on Coeur d'Alene Mining District, Bunker Hill Mine highlighted in red (IGS 2002).

The sediments of the Belt-Purcell rocks were deposited in an intracratonic basin associated with rifting in the interior of the Rodinia Supercontinent. As no known volcanism is associated with this rifting, it appears to be related to lithospheric tension and not the ascent of a magmatic plume in the crust shoving overlying sediments aside, making it a passive rather than an active rift system (Lyndon, 2007).

Contacts between rock units and progression between lithologies show a continuously aggrading sequence of deposition, largely from flooding in fluvial and tidal systems, with no erosional contacts or large-scale channel-scouring bedforms. This indicates deposition in a low-energy, shallow-water environment in a rapidly subsiding, sediment-starved basin with ample accommodation space for sediment inflow. Carbonate units in the Supergroup show periodic connections between the depositional basin and the open ocean allowed for shallow flooding of the entire basin by seawater, although lack of tidal and wave scouring textures or transgressive-regressive depositional and erosional sequences indicate that the connection was never large enough for transmission of tidal or oceanic storm forces.

Individual sedimentary beds and units within the Belt-Purcell Supergroup do not display strong lateral continuity, reflecting active subsidence in the basin and varying sediment sources. Thickening of the stratigraphic units to the south suggests that the basin in which they were deposited was growing at depth and laterally with down-to-the-south normal fault movement of crustal blocks within the basin (White, 1977). Sources for sediments have been identified as coming from the south and southwest for the majority of the life of the Basin.

Burial of the Belt Basin under later sedimentary and igneous rock packages, all now eroded away, lithified and preserved the entire stratigraphic section. Deep burial resulted in low-grade metamorphism, fusing the grains of sandstone together into hard, competent quartzites, and altering clay-rich shales into argillites and siltites (Herendon, 1983). Age dates for deposition of the Belt rocks have been established at 1400-1470 million years ago from U-Pb age dating of detrital volcanic zircon grains (Hobbs, et al, 1965).

7.1.2 REGIONAL STRUCTURE

The rocks of the Belt Supergroup have been subjected to a complex series of deformational events over the 1.4 billion years since deposition, with the focal point of many of these forces roughly underlying the current Coeur D'Alene Mining District ("CDA"). Regardless of which detailed geologic interpretation one chooses to define individual deposits, it is clear that the rocks have seen a complex structural history of folding, shearing and faulting that have given the entire District a deep-seated plumbing system for ascending, mineral-bearing hydrothermal fluids.

The following figures and much of the interpretation are taken from United States Geologic Survey Professional Paper 478: Geology of the Coeur d'Alene District, Shoshone County, Idaho (Hobbs, et al 1965). Structure-1 through Structure-6 are the insets showing progression of structural events in Figures 7-3 and 7-4 below.

The first structural event to affect the Belt Rocks in the CDA ("D1") was compressive forces coming from the southwest and northeast which formed northwest oriented anticline and syncline pairs with a moderate plunge to the northwest, with local overturned folds and thrust faulting (Fig 7-4: Structure-1). Following the formation of the NW trending folds, crustal stresses changed from SW-NE compression to west-northwest and east-southeast ductile shearing ("D2"). This bent and rotated the limbs of the D1 folds, creating kink-folds along the axial planes (Fig 7-4: Structure-2).

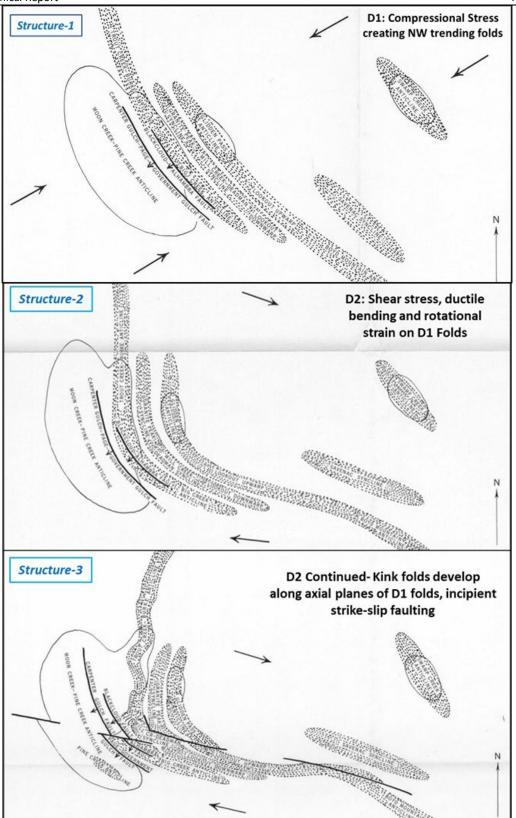


Figure 7-3- (1 of 2) Diagrammatic sequence of large-scale events in the structural history of CDA District rocks

Folding and rotation continued to intensify in a structural knot centered over the current CDA Mining District, with incipient strike-slip faulting beginning to accommodate stress within the plunging hinges and along the axial planes of the D2 folds and rotation centers (Fig X4, Structure-3). This was followed by emplacement of monzonite stocks in elongate bodies, roughly parallel to the rotated N-S fold axes, north of the ancestral Osburn Fault (Fig 7-4, Structure-4). These monzonite stocks have been dated at roughly 100 million years old by lead-alpha methods (Hobbs, et al, 1965), placing them in the

same Cretaceous age range as the rocks of the Atlanta and Bitterroot lobes of the Idaho Batholith to the south. Much of the mineralization in the CDA Mining District was likely emplaced during this episode of maximum folding and stretching, along with the added heat source of the intrusions. Although there have been many theories regarding the timing, formation and source of mineralization in the CDA Mining District over the 140 years of mining and exploration, the culmination of fold intensity and intrusive emplacement agrees with most all further, more-detailed interpretations.

With continued crustal stresses, discontinuous fractures propagated through the stratigraphic section to become throughgoing structures. Ductile folding of the rock package ceased as strike-slip movement along these W-NW striking faults accommodated crustal stresses (Fig X4, Structure-5). This corridor corresponds with the Lewis and Clark Structural Zone, a long-lived, apparently basement-rooted, westerly trending structural zone cutting across northern Idaho and western Montana (White 2015). Further movement along these westerly faults coalesced into the Osburn Fault, the major structure throughout the Silver Valley and CDA District, which at present position shows as much as 16 miles of right-lateral, strikeslip displacement. The Structure-6 inset in Figure X4 shows the current position of the fold axes, faults and intrusive bodies.

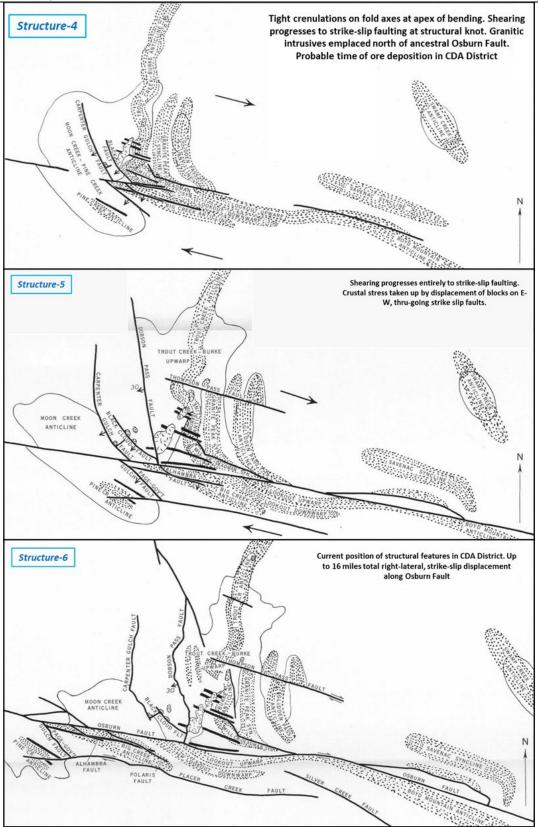


Figure 7-4 (2 of 2) Diagrammatic sequence of large-scale events in the structural history of CDA District rocks

7.2 PROPERTY GEOLOGY

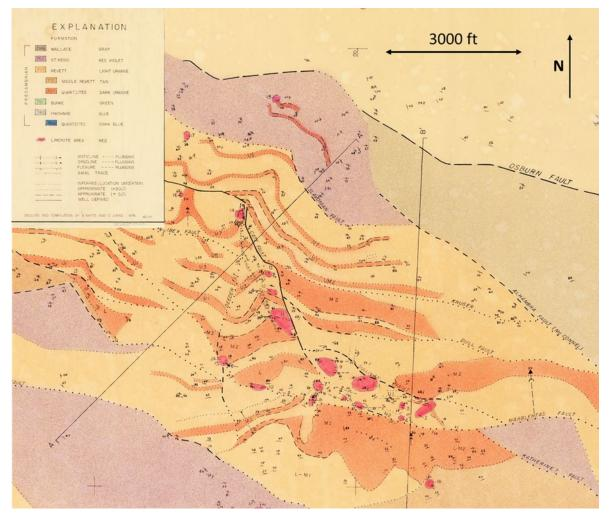


Figure 7-5 Surface geology over Bunker Hill Mine. Cross-Section A-A' shown below in Fig. X10. (White and Juras 1976)

7.2.1 LOCAL STRATIGRAPHY

Mineralization at the Bunker Hill Mine is hosted almost exclusively in the Upper Revett formation of the Ravalli Group, a part of the Belt Supergroup of Middle Proterozoic-aged, fine grained sediments (Fig. 7-5). As the Middle and Lower Units of the Revett formation and the stratigraphically overlying St. Regis formations do not host appreciable mineralization, mine geologists at Bunker Hill did not spend a great deal of time mapping or interpreting these units. As this is still the case as far as known mineralization or exploration targets, the local rock package is restricted to the Upper Revett formation sediments. One west-northwest striking mafic dike has been noted on mine maps in development drifts to the north of any known mineralization, but little is known of this feature and no mineralization or alteration is associated with it.

Given the ubiquitous fine-grained nature of Belt Group sediments in the CDA District, putting together a proper stratigraphic section had always proved enigmatic to area geologists, with correlation between adjacent mines difficult due to discontinuity of units and differences in nomenclature. It was recognized that there are fairly abrupt lateral gradations of compositions and textures within the stratigraphic package, reflecting active subsidence of the Belt Basin and the changing influx of sediments. As has long been informally recognized by mine operators in the Bunker Hill area, preferential host rocks for mineralization are the more competent quartzite units within the Upper Revett formation.

For much of the history of the Bunker Hill, mining focused on mineralized zones and veins that outcropped on surface, and so little geologic knowledge was needed to find or follow these structures. By the mid 1970's, these large ore bodies (such as the March) had been mined out, and the Company had to develop an exploration plan to locate additional mineable resources.

Following extensive mapping, measured stratigraphic sections and comparison with drill core and mine level mapping during a research program in the 1970's, Brian White developed a detailed stratigraphic section for the Upper Revett

formation in the immediate Bunker Hill Mine area that greatly simplified interpretations of structural offsets and eliminated needless ranges of description for rocks of the same lithologic facies (Fig. 7-6).

White delineated the rocks in the Bunker Hill Mine area into three lithologic types:

(**Q**) Quartzite: fine-grained, clean and well sorted with a vitreous appearance on fractures, almost entirely quartz with minor feldspar, thick bedded to massive, local crossbedding. Quartz grains fully fused, continuous metal streak with nail scratcher, ideal host to mineralization. Generally white to light gray color.

Page 74

(SQ) Sericitic Quartzite: dominantly fine-grained quartz sand protolith, feldspar and clay content altered and mobilized to interstitial sericite during burial metamorphism. Fairly competent, intermittent streak with metal scratcher, thick to thin bedded, decent to marginal host rock to mineralization. Light to dark gray in color, distinct light green-gray in weathered outcrop.

(SA) Siltite-Argillite: anything that is a dominantly mud, silt or clay protolith, representing a distinct lower-energy, deeper water depositional facies than the shallow-water to sub-aerial, relatively high-energy quartzite units. Thin, planar bedding with local ripple marks and sediment loading textures. Very poor host rock for mineralization unless cut obliquely by vein structures. Highly variable color, generally shades of green with occasional shades or red and purple.

A series of distinct sediment packages were identified in the Upper Revett formation across the mine workings. From bottom to top of the section (Fig. X6), these are the:

Lower L-0 though L-6 quartzites

Middle M-1 siltite-argillite, M-2 quartzite and M-3 siltite-argillite

Upper U-1,2,3,4 and 5 quartzites and U-6 siltite-argillite

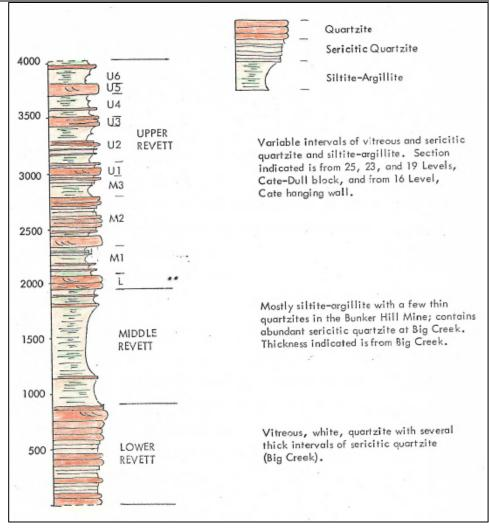
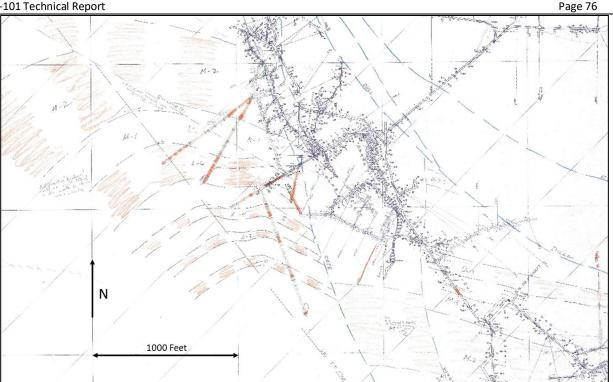


Figure 7-6 Stratigraphic section of Revett formation in Bunker Hill area (White, 1976)

Geologic mapping and interpretation progressed by leaps and bounds following the recognition of a predictable stratigraphic section at the Bunker Hill Mine, and enabled the measurement of specific offsets across major faults, discussed in the following section. From an exploration and mining perspective, there were two critical conclusions from this research: all significant mineralized shoots are hosted in quartzite units where they are cut by vein structures, and the location of the quartzite units can be projected up and down section, and across fault offsets, to targets extensions and offsets of known mineralized shoots and veins.

An example of mine level mapping from Bunker Hill Level 17 is shown in Figure 7-7 below. Quartzitic packages are the orange colored units and the outline of mine workings is in black along the right half of the image. As one can see from the drill holes shown in the center with lithology logging drawn on, exploration efforts in the 1970's were targeting quartzite units at fold hinges and intersections with mineralized structures.





7.2.2 LOCAL GEOLOGIC STRUCTURE

The rocks of the Bunker Hill Mine have a very complex geologic history, as described in Section 7.1.2 of this Technical Report. On a mine scale, many of the regional patterns are evident in local folding and fault offsets.

7.2.2.1 FOLDING

The oldest structural feature evident on the Property is the Tyler Ridge flexure, the anticlinal portion of a parasitic fold on the north flank of a large-scale, northwest-trending fold to the southwest that formed from the D1 event described in Section 7.1.2 (Figure 7-3, Inset Structure-1). This fold originally trended W-NW, and plunged gently NW (Juras, 1977).

The next significant structural event to affect the rocks was the upwarping of the Big Creek anticline, an E-W trending fold with a slight dip E. The rocks of Bunker Hill are in the north limb of this anticline, which has been overturned to the north due to compressive stress from the south. The axial plane of the Tyler Ridge Flexure has thus been rotated to plunge to the W-NW at -20 to -35 degrees (Fig. 7-8), and the local bedding rotated to be overturned and dipping steeply to the S-SW (Juras, 1977). The Bunker Hill Mine workings lie in the north limb of both the Flexure and the Big Creek Anticline, and mineralization roughly parallels the plunge of the apex of the Tyler Ridge Flexure.

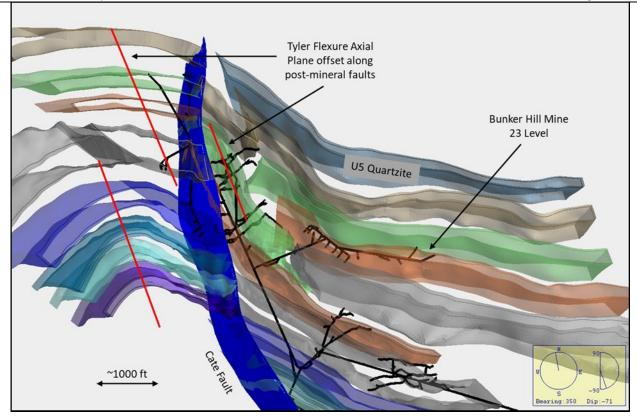


Figure 7-8 Isometric view of Vulcan 3D model of L-0 through U-5 Quartzite units, looking nearly down-plunge on the Tyler Ridge Flexure axial plane, shown as red lines offset by faults. Note post-fold offsets of stratigraphy along numerous faults, only Cate Fault i

Structural preparation in the form of brecciation along the apexes of folds, bedding-plane shearing and faulting, axial planar fracturing, and flexural cracks in quartzite beds of the Upper Revett formation during these two structural events, shown diagrammatically in Figure 7-9 below, was undoubtably critical for the emplacement of mineralization. Some workers have concluded that mineralization at Bunker Hill was emplaced contemporaneously with these folding events. Reports by Dwight Juras (1977, 2020) have indicated that siderite-pyrite-sphalerite veins (Bluebird Veins) formed during this W-NW folding event, and later, cross-cutting argentiferous galena-chalcopyrite-pyrite-quartz veins (Galena-Quartz Veins) were emplaced during formation of the E-W trending, north-verging Big Creek Anticline. Others have argued that metals in the CDA District sourced from a shear-zone type base metal + silver mineralizing system, similar to a shear-zone hosted gold deposit, associated with later movement in the Lewis and Clark Structural Zone, with mineralizing fluids taking advantage of the same structural preparation in the quartzite host rocks (White 1994, 2015).



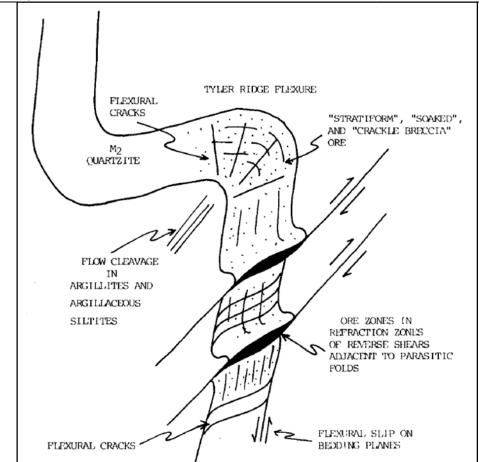


Figure 7-9 Diagram of structural preparation of a quartzite bed from folding stresses (Juras and Duff, 2020)

7.2.2.2 FAULTING

The district-scale Osburn Fault lies immediately to the north of the Bunker Hill Mine workings, striking E-W and dipping steeply south. This fault has had the most recent and significant movement in the CDA District, with up to 16 miles of right-lateral displacement. Because of this movement, and the likely rotation of other fault surfaces and bedding that are cut by it, many of the faults at Bunker Hill appear in plan view to be S-SE horsetail splays out of the Osburn Fault (Fig. 7-5). This is not the case however, as the other faults in the Mine area pre-date the Osburn Fault and resulted from entirely separate and different stress regimes.

The oldest faults at Bunker Hill are N-NW striking, flat to gently SW dipping, and have from 100-1600 ft of reverse offset, generally to the north or east (Towers, Motor, Sierra Nevada and others). These structures host vein mineralization in some areas where crossing preferential quartzite units, but otherwise cut and offset all vein types in the mine (Juras and Duff, 2020). These are the least understood of the faults at the mine, as it is difficult to represent flat-lying structures with traditional geologic mapping methods, and difficult to drill-test these structures from mine workings at similar elevations.

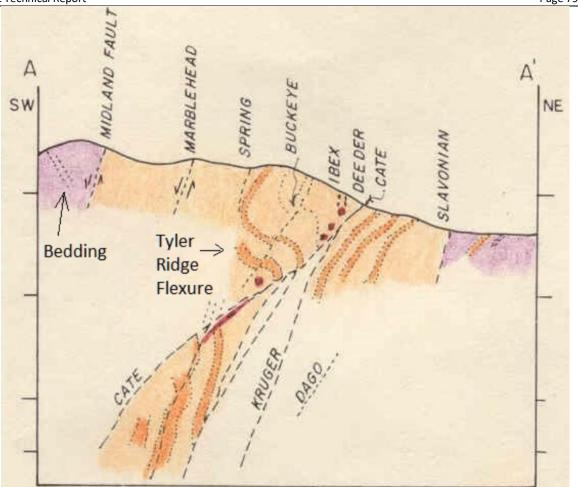


Figure 7-10 Cross-section A-A' looking W-NW, not to scale, from surface geology map Fig. X5 (White and Juras 1976). Darker orange is quartzite bed in Upper Revett Formation, legend on Fig. X5

The next faulting event is a series of steeply W-NW striking, south-dipping normal faults with significant offset down to the south. The most prominent of these, the Kruger, Slavonian and Dull Faults from east to west (Fig. 7-10, Slavonian and Dull are unlabeled fault traces between Kruger and Cate Faults), each have +1000 ft of displacement, and combined with other subparallel faults, the total displacement across these structures is estimated at more than 6000 ft (Farmin, 1977). These faults run subparallel to bedding in the Upper Revett formation, generally staying in the same siltite-argillite bed for great distances until they cross a structural inflection and jump up or down in the section. This factor, along with conspicuously thin zones and limited fault gouge given the amount of displacement, indicates these are largely bedding-slip faults resulting from differential movement between beds during folding. There is a similar set of faults in the hanging wall of the younger Cate Reverse Fault (Marblehead, Buckeye, Ibex and others) that also show down-to-the-south, normal-fault offset. These are likely directly related to the faults in the footwall of the Cate Fault, at least in age and genesis, but the large reverse offset along the Cate Fault has obscured this relationship.

The youngest and most prominent major fault in the Mine is the Cate Fault, a NW-striking, SW-dipping reverse fault with 400 vertical feet of up-to-the-north displacement and some rotational movement (Fig. 7-8). This fault likely formed at the waning stages of the northward-verging folding that produced the Big Creek Anticline, and seems to have accommodated a transition from ductile to brittle deformation, possibly due to a shallower depth within the crust after up-warping from folding. The Cate Fault is younger than all major folds, faults and veins in the Mine. Movement along the Cate Fault, and more recent movement along the Osburn Fault, has caused slight remobilization along many older structures, resulting in small-scale structural textures that have been troublesome to placing actual structural events in the proper chronological order.

Much of the historic production at Bunker Hill came from W-NW trending, SW dipping veins with sphalerite-pyrite-siderite mineralization ("Bluebird Veins") and hybrid ore bodies where these veins are cut by later NE striking, SE dipping Galena-Quartz Veins, discussed in next section. Because the Cate Fault follows the trend of the Bluebird Veins, it was thought that

the Cate Fault and related structures were the plumbing and driving mechanism behind vein emplacement for the first 90 years of mining. Geologic studies towards the end of major mining operations at Bunker Hill in the late 1970's established that movement along the major faults mapped on surface and underground cuts and offsets all know types of mineralization (Juras 1977).

7.2.2.3 VEINING

The Bunker Hill Mine has largely exploited mineralization that in a general sense can be defined as vein deposits. These will be discussed in detail in the following section of this Technical Report, but are also included here to provide proper structural context. The vein deposits can be divided into two groups based on cross-cutting relationships, orientation and mineralogy (Juras and Duff, 2020):

Bluebird Veins: Earlier event, W-NW striking, SW-dipping (Fig. 7-11), variable ratio of sphalerite-pyrite-siderite mineralization. Associated with axial planar fracturing, flexural cracks, and brecciation in quartzite beds along the hinge line of W-NW trending folds. Where mined, these are thick, tabular zones that have abrupt but gradational margins, with fairly solid zones of sulfide mineralization laterally grading to mineralized sheeted fractures and thin stringers along bedding in adjacent sediments. These "Stringer" zones can be large enough to constitute economic mineralization, as in the Guy Cave, UTZ, Newgard and Quill Zones, but they reflect a second-order control on mineralization.

Galena-Quartz Veins: E to NE striking, S to SE dipping (Fig. 7-11), quartz-argentiferous galena +/- siderite-sphaleritechalcopyrite veins, sinuous-planar with sharp margins, cross-cut Bluebird Veins. Large, Hybrid mineralized zones are formed at the intersection of Galena-Quartz Veins with Bluebird Veins, where the Bluebird Vein is enriched in lead and silver by the replacement of siderite by galena.

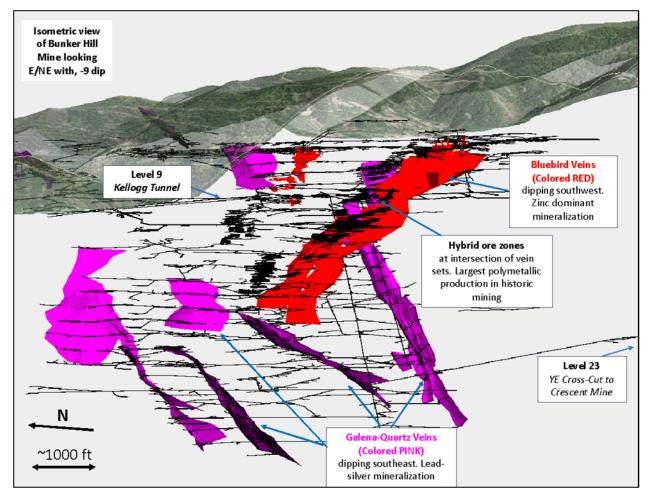


Figure 7-11 Bunker Hill Mine workings with 3D vein models showing difference between Bluebird and Galena-Quartz Vein systems and location of hybrid mineralized zones.

7.3 MINERALIZATION

The Coeur d'Alene Mining District has produced phenomenal quantities of silver, lead and zinc, with significant copper, antimony and cadmium byproducts, and a peripheral belt of small gold deposits to the north. This production has come from a spectrum of deposits that reflect the varying structural, pressure-temperature and geochemical characteristics of the mineralizing systems. Mineralization at Bunker Hill has similarities to other mines in the District such as the Sunshine, Crescent and Galena, but represents a distinct suite of structural controls and mineralogy that is probably part of a large-scale zonation pattern.

Virtually all modern metal production at Bunker Hill has come from lead (galena) and zinc sulfide (sphalerite) mineralization, with silver a by-product of lead refining. Historic production in the upper levels of some of the GQ veins came from tetrahedrite (copper-iron-antimony sulfosalt, silver can substitute for copper to create very high Ag values) and cerussite mineralization (lead carbonate, surface weathering product of galena), and silver values in these working likely had some degree of supergene enrichment.

Stopes on the Jersey vein at Bunker Hill encountered oxidized lead-silver mineralization with abundant world-class pyromorphite crystals near their northern extent. Attempts were made to process this material through an oxide circuit at the mill, but the attempts proved to be non-economic. The pyromorphite zone was mined for mineral specimens after the close of major mining operations, and fine pieces from this are undoubtably some of, if not the highest value-per-ton material that has ever been extracted at Bunker Hill, gracing cabinets at most prestigious mineral museums across the world.

Mineralization at Bunker Hill falls in four categories, described below from oldest to youngest events:

Bluebird Veins ("BB"): W--NW striking, SW-dipping (Fig. 7-11), variable ratio of sphalerite-pyrite-siderite mineralization. Thick, tabular cores with gradational margins bleeding out along bedding and fractures. Detailed description in Section 7.2.2.

Stringer/Disseminated Zones: Disseminated, fracture controlled and bedding controlled blebs and stringer mineralization associated with Bluebird Structures, commonly as halos to vein-like bodies or as isolated areas where brecciated quartzite beds are intersected by the W-NW structure and fold fabrics.

Galena-Quartz Veins ("GQ"): E to NE striking, S to SE dipping (Fig. 7-11), quartz-argentiferous galena +/- siderite-sphalerite-chalcopyrite-tertahedrite veins, sinuous-planar with sharp margins, cross-cut Bluebird Veins. Detailed description in Section 7.2.2.

Hybrid Zones: Formed at intersections where GQ veins cut BB veins (Fig. 7-11), with open space deposition of sulfides and quartz in the vein refraction in quartzite beds, and replacement of siderite in the BB vein structure by argentiferous galena from the GQ Vein.

Mining efforts at Bunker Hill focused on different types of mineralization as discovery, technology and metal prices demanded and allowed. Early mining in the late 1800's was focused on outcropping or near-surface, silver-rich Hybrid Zones and Galena-Quartz Veins. With the construction of a lead smelter in 1917 and an electrolytic zinc recovery plant in the 1920's, the Company began to mine larger tonnage, zinc-dominant Bluebird zones such as the Guy Cave and the UTZ, Quill and Newgard Zones. All galena at Bunker Hill is argentiferous, and the vast majority of the silver that has been recovered over the life of the mine has come from smelting galena. Silver-rich tetrahedrite (freibergite) has been found in some of the shoots on the GQ veins, but has not been a major constituent of the overall tonnage.

The four types of mineral zones listed above are truly only two separate structural events: the NW trending Bluebird Veins and the E-NE trending Galena-Quartz Veining. Initial 3D modeling (Rangefront Technical Services 2020) and structural + mineral zonation analysis (Juras and Duff, 2020) has indicated the various vein segments are likely post-mineral offsets of two vein systems that initially comprised four distinct Bluebird Veins and three to five Galena-Quartz Veins.

Although the mineralogy of the two veins types is distinct, and there are significant differences in vein textures and structures that are not germane to this Technical Report, the physical mechanism of both types of mineralization is sulfide minerals filling open spaces (Duff, personal communication, 2020). The creation of intra-bed open space by differential movement of a folded rock package leading to a structurally prepared host rock, as shown in Figure X9, is one of the main theories regarding the origins of mineralization along these structures (Juras and Duff, 2020).

Quartzite is the primary host to mineralization in all vein types, deposited in open-space caused by refraction of the vein structure as it passes from softer siltite-argillite packages into quartzite units. The vein deflects to cross the quartzite unit more orthogonally, bending to normal with the bedding plane, in essence decreasing the length of quartzite that needs to fracture to continue propagation. Mineralizing fluids ascending the vein structure deposited sulfides in the open-spaces and

pressure shadow created by these refractions. Although the veins are commonly mineralized to some degree along their entire length, economic ore shoots in historic mining operations were largely hosted in these dilated zones in quartzite beds, with the shoot plunging up and down at an orientation defined by the intersection between the vein and bedding (Juras and Duff, 2020).

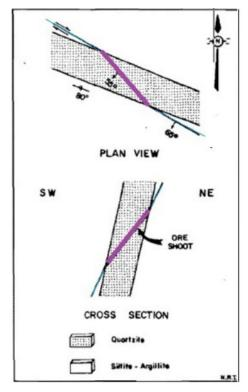


Figure 7-12 Plan view and cross-sectional diagram of formation of mineralized shoot along vein in quartzite unit where rheologic contrast between argillite and quartzite causes refraction of vein surface (Juras, 1977)

The largest historically mined stopes were on Hybrid Zones such as the March, which was mined for more than 40 straight years (Fig. 7-11). The large size reflects the open space available to mineralizing fluids, in the form of the refraction shoot created in the quartzite as shown above, and the replacement of siderite (iron carbonate) in the original Bluebird Vein by argentiferous galena from the Galena-Quartz Vein. This essentially replaces portions of the Bluebird vein that are non-metal bearing with lead-silver mineralization, while leaving the zinc deposited during the BB vein event, creating high-value polymetallic grades of mineralization.

7.3.1 ALTERATION

Alteration in the CDA in general is not as obvious or pronounced as large, predictable zonation patterns that are commonly found around porphyry Cu, epithermal vein Ag-Au, Carlin-Type gold and many other deposit types. There are halos of disseminated sulfide minerals and siderite in wallrock surrounding both BB and GQ vein types, diminishing rapidly away from the vein contact, typically along bedding or pre-existing fractures. Some bleaching is associated with mineralized structures, and limonite staining where they outcrop on surface, but these are largely weathering features on sulfide bearing rocks.

Elsewhere in the CDA District, disseminated carbonate zonation has been observed in vein wallrock, progressing from proximal siderite (iron carbonate) to ankerite (iron-calcium carbonate) to distal calcite (White, 2015). This has not been well documented or commonly observed at Bunker Hill and so is not currently mapped or modeled.

As it is currently understood and observed, there are no distinct alteration patterns at Bunker Hill that can be used for detailed exploration targeting, nor any alteration types that would impede potential future mining operations.

8 DEPOSIT TYPES

Page 83

The ore deposits in the Coeur d'Alene Mining District (the "District") are amongst the most studied in the world due to the prodigious metal production and long history of mining. There are large scale similarities between the deposits as a whole, but each deposit has its own specific structural, lithologic and mineralogical zonation controls. These controls became increasingly well understood at mine-scale across the District in the 1970's and 80's, but regional-scale controls remain enigmatic, conceptual and subject to much academic debate.

In the most general sense, deposits in the District are orogenic, polymetallic veins with lesser disseminated mineralization emanating from the principal veins. There are clearly multiple phases of mineralization, with different causative structural events for each, and hosted across the Ravalli Group stratigraphy in the St. Regis, Revett and Burke formations within the District. Lead, zinc and silver in varying ratios are the principal metals at all of these deposits, with lesser copper, antimony and cadmium historically recovered.

The veins in the District have been divided into two groups based on ore mineralogy: a low-silver galena-sphaleritepyrrhotite-pyrite type, and a high-silver galena-tetrahedrite type (Leach et al., 1998). Prior studies had given ages of 1400-1500 Ma by Pb/Pb isotope modeling of galena from a low-silver type vein (Zartman and Stacey, 1971). In the 1998 Leach Report, gangue minerals from a high-silver type vein were age dated using Ar/Ar and Rb/Sr methods and gave ages as young as Cretaceous aged (~90-110 Ma). These disparate age dates were explained in that report by two mineralizing events: an earlier low-silver, lead-zinc-silver event during diagenesis and folding in the mid-Proterozoic, and a later high-silver galenatetrahedrite event in the Cretaceous, associated with emplacement of the Idaho Batholith and smaller, similar aged and composition stocks to the north of the Osburn Fault in the CDA District.

Reports on Bunker Hill Mine Geology by Juras and Duff (2020) note two vein types as well (BB and GQ as described in Section 7), that roughly match the compositional differences and have the same age relationships as the two types described by Leach. Juras interprets emplacement of the earlier Bluebird series of veins at Bunker Hill to be contemporaneous with early W-NW fold development (see section 7), and the later NE Galena-Quartz veins to represent a separate, more brittle structural event, likely related to the E-W Big Creek Anticline uplift.

Both vein sets at Bunker Hill exhibit textures typical of orogenic veins, with no boiling textures or sharp textural differences from pressure-temperature changes, nor any significant wallrock alteration other than disseminations of the vein minerals. The huge vertical extent (3000-600ft+) of mineralization typical of all the vein types in the District strongly indicates that all mineralization was emplaced at moderate to deep crustal levels. Juras and Duff note examples of open-space-filling textures in sulfide minerals in veins in their 2020 report, and classify all of the veins at Bunker Hill as open space fissure veins. If all of these observations hold true, an active fold system is one of the few ways to geologically explain the spaces and pressure shadows necessary to form those open-space cavity-fill textures under the pressures and temperatures present at the time of vein emplacement.

As noted earlier in Section 7, Brian White (1994) has suggested that the entire CDA District is the base metal equivalent of a Shear-Zone hosted gold deposit, with shearing along the Osburn Fault splay of the Lewis and Clark Structural Zone, and heat supplied by the Cretaceous-aged intrusive rocks. In this model the mineralizing fluids travel up metamorphic lineations and take advantage of the same structurally prepared quartzite host rocks and structural pathways as the Juras-Duff model. Since the Juras-Duff Model is built on the same data set currently available to the Company and actively being used for geologic modeling, the fold-associated vein emplacement theory is the geologic model currently being employed to aid exploration and resource delineation drill planning.

9 EXPLORATION

BNKR has a rare exploration opportunity available at the Mine and has embarked on a new path to fully maximize the potential. A treasure trove of geologic and production data has been organized and preserved in good condition in the mine office since the shutdown of major mine operations in the early 1980s. This data represents 70+ years of proper scientific data and sample collection, with high standards of accuracy and precision that were generally at or above industry standards at the time.

The Company saw the wealth of information that was available but not readily usable, and embarked on a scanning and digitizing program. From this they were able to build a 3D digital model of the mine workings and 3D surfaces and solids of important geologic features. To add to this, all of the historic drill core lithology logs and assay data (>2900 holes) was entered into a database and imported with the other data into Maptek Vulcan 3D software.

By digitizing geologic maps of the mine levels, and connecting major faults, veins and stratigraphic blocks, it was possible to put into three dimensions ideas that had previously been confined to the brains of Company geologists, plan maps and paper cross-sections with data projected by hand. See an example in Figure 9-1 below, an isometric view of a cross section along the Bunker Hill #2 shaft, with slices of maps from Brian White's 1977 stratigraphic research program shown in proper georeferenced location for the 9, 11, 13, 15, 17, 19, 21, 23, 25 and 27 Levels.

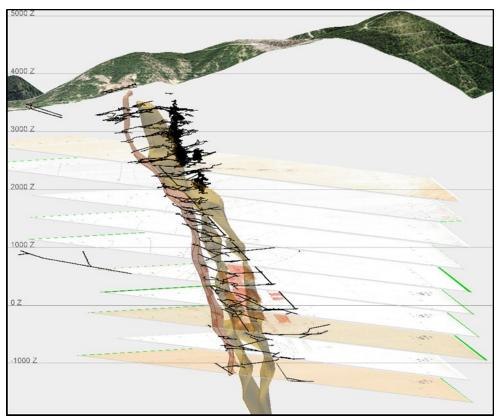


Figure 9-1 1500 ft thick cross-section along BH #2 Shaft, looking at 106 azm, -12 degrees. Mine levels and shafts are black lines, thin dark orange shape between levels on left is 3D model of U-1 quartzite unit of Revett formation, thick orange shape is M-3 siltite-argillite unit. Shapes built directly from original field mapping.

There were a number of research programs at Bunker Hill undertaken in the 1970's to discern lithologic and structural controls on mineralization so as to conduct more effective exploration programs to replace diminishing reserves, discussed in Section 7 and 8 of this Technical Report (White, 1976, Juras, 1977). The Company is now able to apply the knowledge and conclusions from these studies in a far easier and more accurate manner than those which were available to prior generations.

The important lithologic control to mineralization is the quartzite units of the Revett formation. These have now been modeled in 3D from level maps and drill hole data, and post-mineral fault offsets can be reversed to reconstruct the folded position of the host rocks at the time of vein emplacement. Bedding patterns can be matched up at scales that were not noticeable in small-scale detailed field mapping in limited mine drift access. Fault offsets can now readily be determined and measured by positions of stratigraphic blocks. Flat faults that cut all types of mineralization, and were previously

difficult to map or project, are now readily apparent in horizontal bends and offsets along units. Not enough work has been done to refine any of the above ideas down to an exact model yet, but the Company has the original data set almost entirely converted to 3D digital format. Figure 9-2 shows models of quartzite beds with offsets along modeled fault planes, cutting through the 9 Level stratigraphic map by White at 2405 ft elevation.

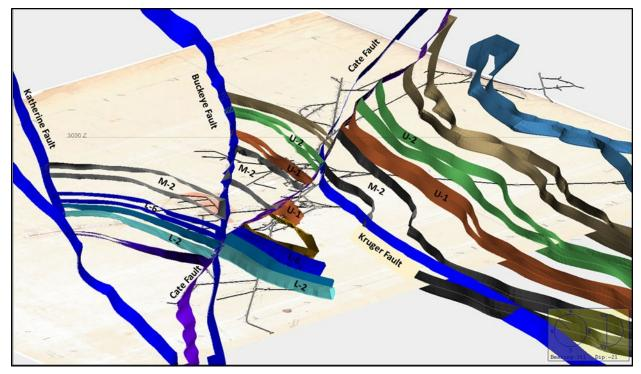


Figure 9-2Isometric view of plan section through 3D lithology and Fault Models at BH 9 Level. View is looking 311 azm, -21 dip, with 100' window on either side of stratigraphy map at 2405' elevation.

Reversing fault offset to reconstruct original positions has shown that the Bluebird and Galena-Quartz vein segments are offsets of original master structures for each type. Modeling is currently on-going to determine the proper offsets to reconstruct the original geometry of these vein systems at time of emplacement, which will likely identify previously unrecognized vein segments, and provide clues to locate offset segments of historically mined veins that were never found with exploratory drifting or drilling from underground.

The Company's current primary exploration focus is on high-grade silver targets that are relatively near surface. Many of the early mines on the Property that were later consolidated under the original Bunker Hill Mining Company extracted high-grade silver mineralization from Galena-Quartz veins, such as the Veral, Sierra Nevada, Caledonia and Deadwoods Veins. Mining stopped in the early 1900's on many of these structures when they were lost where they were cut off by faults. As the geology was poorly understood at the time, and core drilling was not available, many of the offset segments were never located and the mines shut down. With the discovery of the extremely large Hybrid March ore body in the 1950's, mining shifted to this easily accessible, high-grade polymetallic mineralization that seemed to have no end in sight.

With so many stopes available to work on this huge Hybrid zone, proper geologic exploration fell by the wayside until the 1970's when the aforementioned research programs were started. With mining ceasing just a few years after the completion of this research, most of the ideas and targets developed did not get tested due to lack of time and resources before the mine closed. High silver prices in the mid 1980's caused the owners to examine silver exploration potential in close proximity to existing mine development (Meyer and Springer, 1985). A number of targets were developed, but once again, only a few were tested with any type of drilling or drifting. The geologic modeling described above is now allowing for Company geologists to examine these silver exploration targets in detail, and project lithology and structural modeling into the areas to refine and adjust the drill targeting and further evaluate the potential. Current exploration targets are portions of GQ Veins that have been offset along steep normal faults, an example of which is shown below in Figure 9-3.

The conversion of so many years of geologic work into a format in which all possible data can be isolated and looked at in 3D at the same time, same scale and same color scheme has allowed Bunker Hill Mining Company to rapidly employ the concepts and ideas of prior generations in exploration targeting, and has allowed comparison of data that was not possible with historic, paper-based geologic techniques. The Company intends to evaluate all of the exploration targets proposed in

the waning stages of mining with the newly compiled dataset, and test as many of them as fit within the current realities of access and water levels

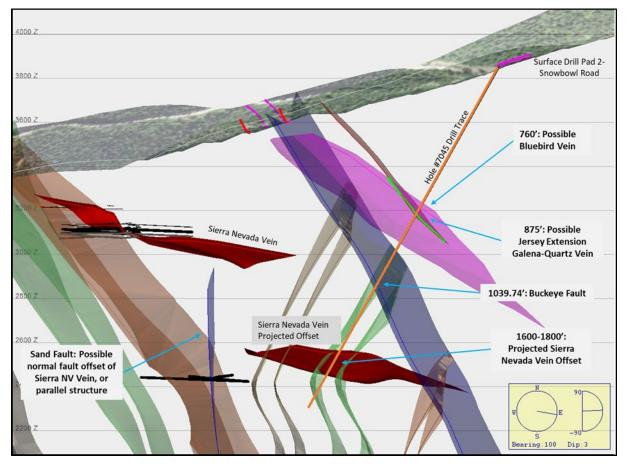


Figure 9-3 Cross-section through Vulcan 3D models along planned drill hole trace showing expected downhole depths of projected geologic features. Historic Sierra Nevada Mine levels in black center right.

10 DRILLING

10.1 HISTORIC RESERVE DRILLING VERIFICATION PROGRAM

Drilling to confirm the Bunker Hill Historic Reserve Estimates started in March of 2020 and finished in July. Twenty-nine holes were drilled in the program for a total of 8987 feet. The first 12 holes of the program were drilled on the 5-level accessed from the Russel tunnel. 13 more holes were drilled Underground from the 9-level accessed via the Kellogg tunnel. 4 holes were drilled from a surface pad outside the historic Homestake portal.

This program was the first diamond drilling to take place since mining operations ceased in the early 1980's. The drill holes were designed by the Qualified Person ("QP") Scott Wilson and were managed on site by geologists from Minex Exploration ("Minex"). Drill pad prep and drill rig mobility logistics were managed on site by a drilling manger from Bunker Hill, supervisor staff from American Drilling Company ("ADC") and the onsite geologists. Drill hole designed azimuths and inclinations were sighted in by the geologist and then a Reflex single shot survey tool was used to take a 40' survey to evaluate set up. This survey was checked to make sure it was within the tolerance of the design and then drilling would continue. Once the total targeted depth was reached, a geologist would observe the core and would determine whether to continue or call the hole done. Upon completion, the survey tool was sent down to take an end of hole survey shot plus one shot every 100' on the way out of the drill hole. These surveys were then approved by the geology team and uploaded into the database along with collar locations picked up the survey team. Throughout the program, ArcGIS and Vulcan software were used to plan out, modified holes, check proximity to historic workings, evaluate deviation, and assess intercepts when assays were returned. At the end of the program the surface holes were grouted in accordance with the Idaho Water Department.

The security of the core was maintained by employees of ADC, and Minex. Core was held by ADC at the drill rig with the rigs both on the surface and underground on the 5 level. Minex would make daily trips to pick up core and get a Chain of Custody signed. On the 9 level, ADC would bring the core out Kellogg Tunnel and it would be signed over to Minex at the during each shift change.

The core was housed on site in a secure core shed where it was washed, logged, photographed, cut, sampled, and then shipped to an assay lab. The geologic characteristics that are determined routinely on the core were lithology, color, hardness, structure, alteration, observed mineralization, and recovery.

Drill Hole	Drill Hole #		То	Interval	Lead %	Zinc%	Silver opt
7001	AZI						
256.5 Dip -0.2		4	6	2	22.80	0.59	8.25
Reserve Block	051-32-	6	9	3	4.36	0.38	1.59
71		9	12	3	15.20	0.46	5.81
		15	18	3	2.93	1.10	1.01
		26.5	29	2.5	3.89	0.06	1.34
		53.5	56	2.5	5.24	0.01	1.60

Drill Hole	Drill Hole #		То	Interval	Lead %	Zinc%	Silver opt
7002	AZI						
253.1 Dip 0.3		5	7	2	24.20	0.53	8.63
Reserve Block	051-32-	11	12	1	14.80	1.35	4.08
71		17.5	19.5	2	16.10	1.05	6.93
		19.5	21.5	2	4.08	0.10	3.12
		23	24.2	1.2	38.70	0.08	12.60
		60	63	3	0.69	3.38	0.38

Drill Hol	e #	From	То	Interval	Lead %	Zinc%	Silver opt
7003	AZI 248.1						
Dip 0.5		12.5	15.5	3	6.92	0.76	2.44
Reserve Block	051-32-	54	56.5	2.5	10.20	1.85	3.10
71		77	79.5	2.5	8.04	0.04	1.97
		79.5	83	3.5	23.10	0.14	4.95
		85	87	2	18.50	0.36	4.61
		93	96	3	7.20	4.88	1.89
		128.5	130.5	2	20.00	0.60	4.46
		130.5	132.5	2	19.40	3.43	5.44
		179	181.5	2.5	25.20	0.07	6.46
		181.5	185	3.5	3.28	0.33	1.10
		229.5	236	6.5	1.35	2.97	0.49
		236	242.5	6.5	2.86	8.56	0.94
		242.5	249	6.5	1.80	8.00	0.76
		251	259	8	0.90	3.64	0.51
		259	265.5	6.5	1.40	6.76	0.54
		265.5	271	5.5	0.80	2.45	0.30
		271	279	8	1.08	3.65	0.50
		279	284	5	1.23	11.50	0.72
		284	288.5	4.5	7.24	0.27	2.40
		288.5	293	4.5	7.12	0.50	2.61
		309	315.5	6.5	5.16	0.15	1.34
		326.5	329	2.5	3.20	0.02	0.80

Drill Hol	e #	From	То	Interval	Lead %	Zinc%	Silver opt
7004	AZI 240.1						
Dip 0.4		9	11	2	18.10	0.23	9.38
Reserve Block	051-32-	11	12.5	1.5	5.00	2.90	1.91
71		41.5	42.5	1	0.48	4.76	0.25
		43.5	44.5	1	0.56	11.80	0.45
		75	76	1	3.39	0.04	1.18
		121	123	2	2.94	2.54	1.04
		228	233	5	1.87	2.54	0.51
		233	238	5	1.54	5.88	0.47
		238	242.5	4.5	1.17	4.04	0.37
		242.5	246.5	4	2.92	4.08	1.96
		253	258	5	3.70	1.94	0.83
		264	267	3	1.93	3.58	0.65
		275.5	278	2.5	13.40	9.44	4.14
		281	285	4	2.41	4.76	0.64
		285	288	3	4.84	3.70	1.44

Bunker Hill Mining Corp.

NI 43-101 Technical Report						Page 89
	291.5	293.5	2	9.96	10.40	2.45
	293.5	298	4.5	5.20	1.06	1.54
	298	303	5	1.88	2.98	0.64

Drill Hole #	ŧ	From	То	Interval	Lead %	Zinc%	Silver opt
7005	AZI						
230.6 Dip1.6		8	9	1	32.00	0.04	12.80
Reserve Block	051-	9	14	5	3.71	1.02	1.53
32-71		84	89	5	3.91	4.92	1.30
		157	162	5	21.80	0.08	7.65
		162	167	5	7.44	0.64	2.32
		167	172	5	7.80	0.19	2.18
		222	227	5	1.60	3.63	0.46
		227	232	5	3.05	5.52	1.00
		232	235.5	3.5	1.50	3.65	0.46
		235.5	239.5	4	1.94	2.09	0.83
		252	257	5	0.99	2.35	0.28
		257	262	5	0.85	2.80	0.23
		262	265.5	3.5	1.00	3.17	0.28
		265.5	270	4.5	1.34	2.28	0.42
		270	275	5	3.98	11.60	1.30
		294	299	5	7.44	7.20	1.96
		299	304	5	4.40	0.11	1.50
		361.5	364.5	3	3.37	3.14	0.97

Drill Hole	Drill Hole #		То	Interval	Lead %	Zinc%	Silver opt
7007 AZI261.1 Dip -10.7		48	53	5	6.24	1.07	1.60
Reserve Block	051-	156.5	164	7.5	0.89	2.99	0.34
32-71		164	169	5	22.00	15.80	5.20
		186.5	194	7.5	1.20	5.08	0.50

Drill Hole #		From	То	Interval	Lead %	Zinc%	Silver opt
7008	AZI						
248.3 Dip -8		60	63	3	2.73	0.26	0.91
		68	73	5	3.72	0.05	1.87
		159	164	5	2.44	3.29	0.58
		164	167.5	3.5	10.80	20.70	2.37
		167.5	170.5	3	15.50	24.20	4.65
		170.5	174	3.5	4.46	7.58	1.29
		174	179	5	2.00	6.82	0.60

Bunker Hill Mining Corp. NI 43-101 Technical Report

NI 43-101 Technical Report						Page 90
	179	184	5	2.91	11.20	0.76
	184	186	2	10.00	19.70	2.26
	186	189	3	1.43	3.22	0.47

Drill Hole #		From	То	Interval	Lead %	Zinc%	Silver opt
7009	AZI						
194.2 Dip1.9		16.5	18	1.5	4.46	4.40	1.16
		32	37	5	3.93	0.02	1.44
		84.5	89	4.5	5.55	0.06	1.18
		384	389	5	8.06	0.07	2.62

Drill Hole #		From	То	Interval	Lead %	Zinc%	Silver opt
7010 178.7 Dip1.6	AZI	34.5	37	2.5	3.93	0.02	1.20
		34.5	42.5	5.5	6.30	0.02	2.17
		48	53	5	3.95	0.03	1.17

Drill Hole #		From	То	Interval	Lead %	Zinc%	Silver opt
7011 167.9 Dip 4.3	AZI	38	43	5	4.95	0.37	3.06
		229	234	5	4.22	0.50	1.75

Drill Hole #		From	То	Interval	Lead %	Zinc%	Silver opt
7012	AZI						
157.1 Dip 1.5		364	369	5	3.22	0.04	4.52
		402	405.5	3.5	11.30	0.08	8.95
		479	482.5	3.5	1.32	2.73	1.43
		569	574	5	1.16	2.78	1.28
		594	599	5	1.01	0.87	4.20
		679.5	684	4.5	1.06	2.65	1.69

Drill Hole #	ŧ	From	То	Interval	Lead %	Zinc%	Silver opt
7020	AZI						
188.1 Dip -13		31.5	35	3.5	0.06	4.04	0.64
Reserve Block	100-	35	38	3	0.45	13.35	1.17
35-21		81.5	83.5	2	4.58	0.97	4.46
		83.5	88.5	5	7.51	2.86	5.43
		123	129	6	1.69	2.73	0.96
		134	140	6	0.57	2.13	0.32

Bunker Hill Mining Corp. NI 43-101 Technical Report

NI 43-101 Technical Report	,					Page 91
	144	148.5	4.5	0.90	2.22	0.50
	148.5	154.5	6	1.61	2.73	0.88
	154.5	160	5.5	1.49	7.11	0.79
	160	164	4	1.76	3.62	0.93
	164	167	3	1.04	2.79	0.47
	167	169	2	6.71	23.00	3.15
	169	171	2	3.11	1.99	1.58
	171	176.5	5.5	1.12	2.62	0.61

Drill Hole	#	From	То	Interval	Lead %	Zinc%	Silver opt
7021A	AZI						
203 Dip -9.7		61.5	66.5	5	1.75	2.85	1.23
Reserve	Block	73	78.5	5.5	1.46	3.56	0.61
100-35-23		82.5	85.5	3	0.98	5.14	0.50
		85.5	89.5	4	1.45	2.86	0.73
		89.5	95	5.5	1.11	4.00	1.08
		95	100	5	3.63	4.95	1.90
		100	106	6	0.57	2.34	0.35
		106	110	4	2.78	6.11	1.81
		110	114	4	1.01	3.40	0.58
		123	128	5	1.70	6.31	0.88
		132.5	137.5	5	1.30	3.46	0.55
		137.5	142.5	5	1.70	4.01	0.70
		142.5	148	5.5	0.96	2.37	0.44
		148	153	5	2.05	3.57	0.82
		153	158	5	1.00	2.27	0.44
		158	163	5	1.00	5.28	0.58
		163	168	5	0.58	3.03	0.41
		187.5	192.5	5	0.87	2.47	0.35

Drill Hole #	ŧ	From	То	Interval	Lead %	Zinc%	Silver opt
7022	AZI						
200.3 Dip 6.8		26	30	4	0.19	2.23	0.44
Reserve Block	100-	30	34	4	0.05	3.72	0.12
35-21		59	63	4	1.64	4.82	0.99
		63	68	5	1.60	5.37	1.23
		68	73.5	5.5	1.94	9.31	1.23
		73.5	78.5	5	11.30	5.63	5.98
		89	94	5	1.55	2.34	0.85

Drill Hole # Fro	m To	Interval	Lead %	Zinc%	Silver opt
------------------	------	----------	--------	-------	------------

Bunker Hill Mining Corp.

NI 43-101 Technical Re	port						Page 92
7027	AZI						
221.5 Dip -16.6		188	193.5	5.5	1.01	2.94	0.44
Reserve Block 24	100-35-						

Drill Hole #	From	То	Interval	Lead %	Zinc%	Silver opt
7028 AZ	1					
166 Dip-15.2	177	182	5	2.00	5.69	0.64
Reserve Block 100-35	- 182	186	4	1.89	9.29	0.70
24	195	200.5	5.5	2.31	4.97	0.99

Drill Hole #	From	То	Interval	Lead %	Zinc%	Silver opt
7031 AZI 147.5 Dip 0	202	205	3	3.39	0.01	0.93
Reserve Block 100-35- 24	235	243	8	0.02	2.86	0.01

Drill Hole #	ŧ	From	То	Interval	Lead %	Zinc%	Silver opt
7033A 211 Dip-18.1	AZI						
211 Dip 10.1		61	63	2	0.03	0.22	8.25
Reserve Block 35-23	110-	103	108	5	0.58	2.06	0.50
55-25							

Drill Hole #		From	То	Interval	Lead %	Zinc%	Silver opt
7035 210.7 Dip -27.3	AZI	55	58	3	8.62	0.67	3.35
		58	60	2	8.65	0.96	5.10

Drill Hole #		From	То	Interval	Lead %	Zinc%	Silver opt
7035A	AZI						
203.4 Dip -28.3		67	72	5	8.76	1.53	3.53
		77	82	5	4.02	1.42	1.25
		87	92	5	8.92	2.61	20.74
		92	97	5	4.49	1.92	1.75
		102	107	5	0.86	7.49	0.67
		107	112	5	1.33	3.60	1.02

10.2 HISTORIC PULPS

Minex employees discovered several thousand historic drill core pulps complete with sample ID numbers on the mine site about mid-April. They later found a handwritten ledger containing drillhole, sample ID number and assay data that provided the information necessary to connect the pulps with drillholes and sampled footages. The author selected several drillholes within the target area that would prove useful in validating the historic assays within the targeted ore bodies.

Correlating the information in the ledger with drillholes found within the targeted areas produced a total of 493 pulps that could provide data useful in verifying historic records. Before assaying the pulps, a Minex employee pulled 30 pulps randomly and used a portable X-ray fluorescence spectrometer to perform an informal assessment of the pulps. Finding that the pulps analyzed with the spectrometer revealed assay values similar to the recorded historic assays, Bunker Hill decided to send the pulps to ALS Global ("ALS") for proper analysis. ALS performed a 4-acid digestion (ME-OG62) analysis for silver, lead and zinc on the historic pulps, as requested by Minex geologists, revealing a statistically significant 1-to-1 trend between the historic assays and the re-run values (see graphs 10-1, 10-2 and 10-3). ALS also provided and inserted standards and blanks at intervals determined by a geologist and in compliance with industry standards.

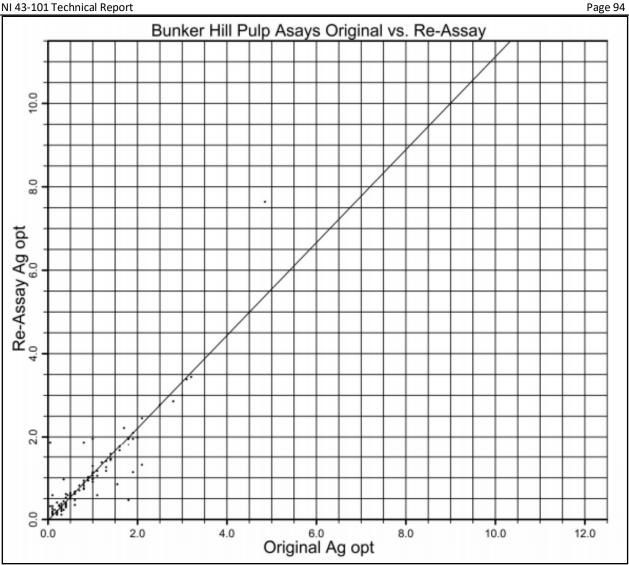


Figure 10-1 Comparison of Historic Pulp Ag Values to Re-Assayed Values

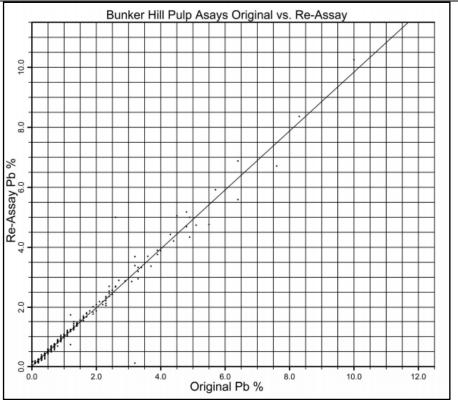


Figure 10-2 Comparison of Historic Pulp Pb Values to Re-Assayed Values

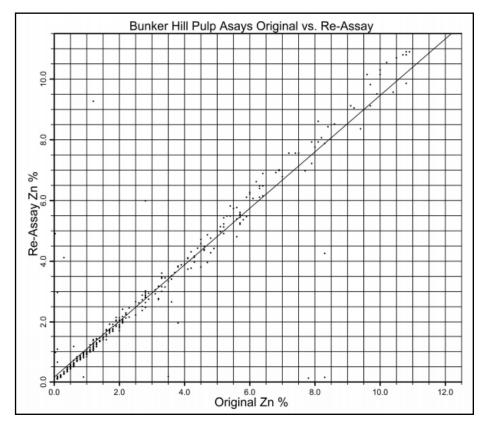


Figure 10-3Comparison of Historic Pulp Zn Values to Re-Assayed Values

11 SAMPLE PREPARATION, ANALYSIS AND SECURITY

Drill core samples were cut and prepared by Minex employees prior to shipment. Half of the core was returned to the core boxes for archive purposes, while half was inserted into sample bags for shipment to the lab for assay. Drill core and channel samples were stored in the core shed located on the mine site and kept under lock and key until dispatched to the lab. Access to the core shed was restricted for all persons not accompanied by a Minex employee.

Throughout the project, multiple analytical laboratories performed assays on the drill core and channel samples collected. The QA/QC protocol in place, in conjunction with the data collected from the laboratories, determined that ALS Global provided the accurate and repeatable results that comply with both NI 43-101 and industry standards. ALS Global holds an industry standard ISO 17025 accreditation, specifying general requirements for laboratory performance.

Upon arrival, the laboratory crushed, split, pulverized and screened all samples at 200 mesh. ALS then performed a 4-acid digestion assay (ME-OG62) for silver, lead and zinc on the drill core and channel samples. Finalized results reported to Minex Exploration then entered the geologic database managed by an independent entity. All results in this Technical Report are based on and published with a high level of confidence in the work performed by ALS Global.

It is the opinion of the author that security the of the samples remained uncompromised throughout the sampling program. Minex Exploration maintained chain-of-custody for the drill core, channel samples and historic pulps throughout the project. They also employed adequate sample preparation methods, as well as followed the proper QA/QC protocols in ultimately selecting ALS Global as the laboratory to perform assays. ALS performed proper analyses on the samples, and the author has full confidence in the validity of the published results.

12 DATA VERIFICATION

The principal author, Mr. Wilson, has verified the data used in this Technical Report by:

- Visiting the Project and confirming the geology and mineralization;
- Visiting the core storage areas and inspecting the core cutting facility;
- Reviewing drill core;
- Verifying the location of drill holes;
- Reviewing the QA/QC protocols;
- And, reviewing the quality analysis of drilling and channel sampling data.

The principal author, Mr. Wilson, concludes that:

- Exploration drilling, drill hole surveys, sampling, sample preparation, assaying, and density measurements have been carried out in accordance with CIM Best Practice Guidelines and are suitable to verify the nature and extent of mineralization
- Sampling and assaying includes sufficient quality assurance procedures
- Exploration databases are professionally constructed and are sufficiently error free to support Mineral Resource estimates.

Therefore, in the opinion of the principal author, such data is adequate and can be relied upon to verify Mineral Resources for the Project as described in this Technical Report.

12.1 STOPE BLOCK VALIDATION

In order to gather data in areas inaccessible to drilling (specifically, historic stopes), BNKR implemented an underground sampling program. Beginning in March 2020, BNKR launched a significant underground sampling program through an independent geologic sampling company, Minex Exploration, with the intent of verifying historic assays and data located on the mine site. PMC, owner of the Bunker Hill Mine, granted access to the onsite historic data, as well as underground portions of the mine. Underground channel sample collection began on the March 28, 2020. Over the following 3 months, a total of 753 samples were collected across ten levels and sub-levels of the mine. Underground sampling concluded on the June 24, 2020. The underground channel, or chip samples, in conjunction with diamond drilling, described in Section 11, substantiated the well-documented mineralization of the historic mine.

12.1.1 SAMPLING TEAMS

Initially, two samplers began sampling using methods described below. Within three weeks, the sampling crew grew from two samplers to a team comprising a sample crew chief and six samplers. As the number of samplers increased, a geologists began to accompany samplers underground daily to perform sample layout, assist with the organized collection of samples and review the work performed.

12.1.2 METHODOLOGY

Collection of samples underground involved a multi-step process beginning with the identification of possible sample locations using historic maps. Targeted stopes fell within the boundaries of the UTZ, Newgard and Quill ore bodies. Scanned mylar maps provided excellent information about underground sample areas. Occasionally, the sample crew discovered an unmapped drift or finger. However, the maps proved to be roughly 95% accurate.

Upon arrival at a sampling location, the geologist began the orientation process by labeling mined out areas, designating each drift, finger, or pillar with a number using spray paint on the ribs. All such labeling was carefully recorded on field maps created from the mylar scans. In several sampling locations, room and pillar methods of mining left pillars that both proved useful in navigating large pillared "rooms" and simultaneously provided opportune sample locations. Once comfortably oriented, the geologist identified specific sampling locations on ribs (and where appropriate, on the back), where samples could be collected perpendicular to the bedding planes of the rock to accurately define the width of a mineralized interval. Inspection of the orientation of the bedding took place at every interval sampled.

While the geologist identified sampling locations within the designated area, samplers barred down loose rock and mitigated for a variety of potential safety hazards. Occasionally, historic mining clutter (pipes, old equipment, timber, etc.) blocked potential sample sites, necessitating its removal prior to sampling.

Sample layout commenced with the geologist and a sampler using a measuring tape reel and spray paint to indicate 5 ft. sample intervals. Vertical lines were painted 5' apart on the ribs, and a single horizontal line connected the two, to indicate

to the samplers where to perform the chip sampling (see Figure 12-1 below). Samples were laid out perpendicular to bedding in 5' sections for as long as there was rock to sample. Prior to painting the ribs, the geologist assessed the stability/safety of each interval. Occasionally, poor ground conditions required skipping an interval where the possibility of rockfall existed. The sampling crew assessed the potentiality for back samples where gaps between the ribs existed. All sample intervals and footages were carefully recorded on field maps.

Initially, samplers approached the sample location with a tarp, a hand sledge and chisel, sample bag, aluminum sample ID tags and a sample tag book. Prior to sampling, the sampler recorded information regarding the sample location including the date, sampler, level and stope, finger/rib/pillar as designated by the geologist, sample interval footage, and rock/mineral description. The sampler wrote the sample ID number on the bag and inserted the paper tag from the sample tag book with the same sample ID into the bag.

Samplers carefully laid the tarp on the sill (floor) beneath the interval to be sampled. Chiseled rock chips removed from the rib or back would fall onto the tarp. Once a sampler removed the appropriate amount of material (between 1 and 10 lbs.) from the sample interval, the chips were collected from off the tarp and placed in the sample bag. The sampler placed the filled sample bag below the sample interval to be photographed and nailed an aluminum tag with the appropriate sample ID number on the right-hand side of the sample interval. Finally, the tarp was removed, cleaned to not cross-contaminate samples, and then moved on to the next sampling interval.

The sampling team quickly realized, however, that the hardness of the host rock (quartzite) significantly hindered the pace of sample collection. The team acquired two battery-operated, hand-held rock saws and, after the geologist performed sample layout, a sampler with the saw made two, 1-inch deep cuts in the rock roughly an inch apart, providing samplers a consistent edge to chisel easily along the entire sample interval. The rock saw significantly improved the rate of sample collection. And as the number of samplers and rate of sample collection increased, the crew chief, with assistance of the geologist, became responsible for preparing sample bags, recording the sample information, and photographing each interval to streamline the process.



Figure 12-1 Rib sample collected from the 082-25-80 sublevel



Figure 12-2 Back Sample collected from the 082-25-80 sublevel

At the end of a day of sampling, the sampling crew removed channel samples from the mine and transferred them to the core shed. As soon as the sampling crew accounted for each sample collected, standards and blanks were prepared and inserted in with the channel samples at a 1:20 interval for both standards and blanks. Minex Exploration employees locked the core shed where the samples were kept after exiting the building each night. Minex Exploration retained full custody of the channel samples from the time of collection until samples were shipped to the lab.

After the samples were secured, the sample crew chief and geologist entered the data about each sample taken during the day's sampling into an excel spreadsheet. Furthermore, they documented the precise location of each sample using georeferenced AutoCAD DWG files (see Figures 1-3 below) to generate a sample's X, Y, and Z coordinates. Merging the sample's physical location with the assay data proved useful in following mineralization trends and comparing current data to the historic results.

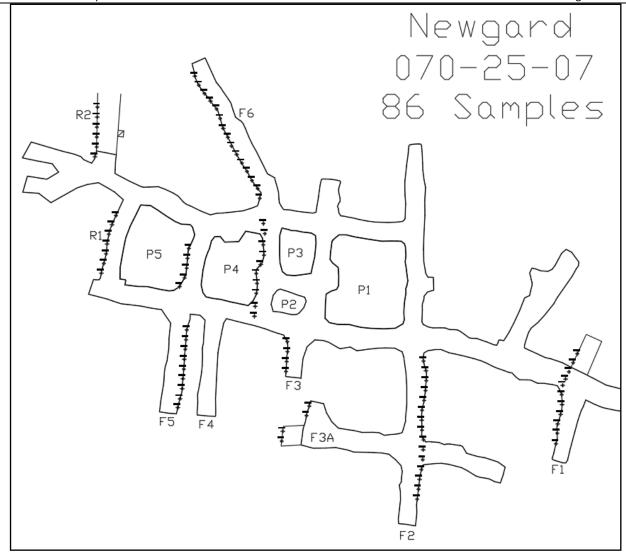


Figure 12-3 Sample locations on the 070-25-07 sublevel using geo-referenced AutoCAD files

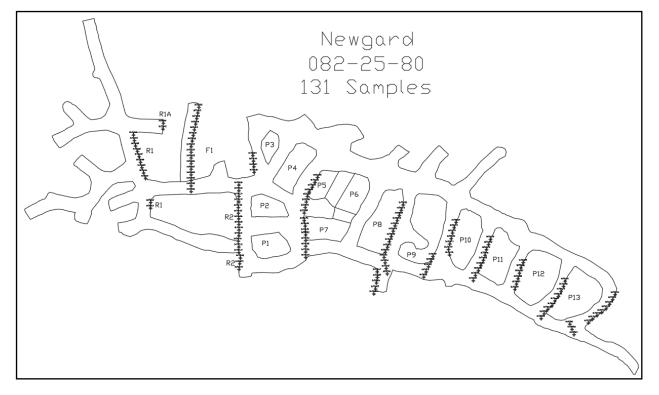


Figure 12-4 Sample locations on the 082-25-80 sublevel using geo-referenced AutoCAD files

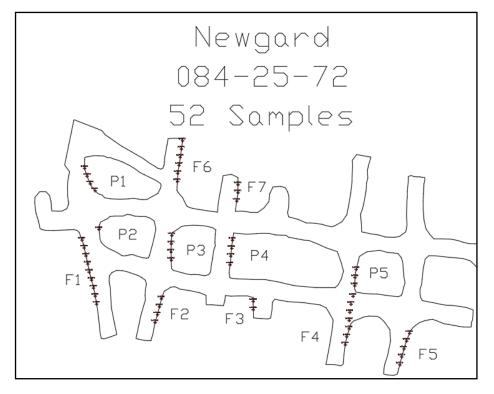


Figure 12-5 Sample locations on the 084-25-72 sublevel using geo-referenced AutoCAD files

A breakdown of sampled areas and the number of samples collected is shown in Table 12-1.

Stopes Samples	Number of Samples		
UTZ	111		
071-25-05	30		
070-25-07	86		
071-25-07	52		
082-25-80	131		
080-25-25	62		
080-25-23	101		
9 Level I-drift	68		
10 Level	70		
11 Level	42		

Table 12-1 Chanel Sample Breakdown

Throughout the underground sampling program, a number of safety and logistical constraints dictated sampling locations. The sampling crew navigated issues such as high backs, unstable or faulted ribs and pillars, poor air quality and gases, ground support, standing bodies of water, areas filled with waste rock, poor ground conditions, undetonated historic explosives, and gaping holes in the back or sill. Samplers frequently consulted with the mine safety manager and, where possible, found a way to safely collect samples. Occasionally, no viable solution to remedy safety issues required samplers to forego sampling in a desired location. Despite the obstacles, no safety incidents occurred during the 3 months of underground sampling.

No mineral processing or metallurgical testing has been performed or carried out.

14 MINERAL RESOURCE ESTIMATES

14.1 SUMMARY

RDA has completed the following Mineral Resource Estimates according to the CIM Estimation of Mineral Resources and Mineral Reserves Best Practice Guidelines. As a US mining operation for nearly one hundred years, there have been historic reserve estimates calculated at Bunker. The Company carried out a recommended work program by the Author to verify the Historic Reserves may be considered a Current Resource Estimate. This current resource estimate treats the historic reserve estimates as Inferred Mineral Resources. In addition, this Technical Report is the first Mineral Resource estimate for Bunker since the adoption of NI 43-101. Mineral Resources have been reported in accordance with the disclosure obligations under NI 43-101.

The evaluation of Mineral Resources for the Project involved the following verification procedures:

- Identify the accessibility of stopes which were part of the historic Bunker reserves;
 - Stopes were accessed with work crews and a rigorous channel sampling program was implemented. The locations previously disclosed reserves located and sampled.
- Establish a drilling program to test and confirm the inaccessible portions of the Newgard and Quill historic Bunker reserves;
 - Estimated mineralization was confirmed by drilling into and through mineral blocks below the water level.
- Review each mineral block estimate for the 1991 reserve;
 - Historic 1991 Reserve calculations were located and tabulated.
- Confirm that the historic Proven, Probable and Possible reserves can be reported as Mineral Resources which meet the reasonable prospects of economic extraction and report as Inferred Mineral Resources as defined by NI 43-101.

Table 14-1 summarizes the Bunker Hill Inferred Mineral Resource estimate, classified according to CIM definitions, for the Project. Reasonable prospects of eventual economic extraction, defined in this section of the report, assume underground mining, and mill processing and flotation of PbAg mineralization and ZnAg mineralization as polymetallic mines typically require Pb flotation and Zn flotation circuits. All estimated blocks meet the Zinc and Lead cutoff grades of 3.3%.

Table 14-1 Bunker Hill Mine Inferred Mineral Resources at Zinc Selling Price of USD \$1.00 per Pound, Pb Selling Price of\$0.80 Per Pound and Silver Selling Price of \$23 Per Ounce (Effective date September 29, 2020)

Inferred Mineral Resources	Tonnes (x1,000)	Pb %	Pb Lbs. (x1,000)	Ag Oz/Ton	Ag Ounces (x1,000)	Zn %	Zn Lbs. (x1,000)
PbAg Inferred Mineral Resources	1,050	7.56	158,815	4.28	4,497	1.50	31,419
ZnAg Inferred Mineral Resources	7,801	1.61	250,740	0.86	6,743	5.44	848,259
Bunker Hill Total Inferred Mineral Resources	8,851	2.31	409,555	1.27	11,240	4.97	879,678

Mineral Resources are not Mineral Reserves and do not have demonstrated economic viability. There is no certainty that all or any part of the Mineral Resources will be converted into Mineral Reserves. Numbers may not add up due to rounding. RDA knows of no environmental, permitting, legal, title, taxation, socio-economic, marketing, political, or other relevant factors that may materially affect the Mineral Resource estimate in this Technical Report. The Qualified Person for the Mineral Resource Estimate is Scott Wilson.

14.2 HISTORIC RESERVE ESTIMATES

Production at Bunker Hill ceased in 1991. US mining operations had no definition of resources as defined by NI 43-101. However historic reserve estimates were updated and used by the company until mining ended. The final documented reserve estimate for the mine was prepared for the year end 1991 reserve estimate (Meyer 1991).

The Bunker Hill historic reserve estimate is relevant to the issuer in the case of this Technical Report. The Mine was operating and in production for decades based upon well-established reserve estimation methodologies for the Project. Mining ceased at Bunker Hill due to economic stress and low metal prices and other factors. The mine did not close due to depletion of mineralization. Likewise, the Msine did not close due to any problems related to the estimation and calculation of reserves. In the opinion of the Author, the reserves were reliable then and the reserves are reliable now. Reserves were

categorized by categories other than those set out in sections 1.2 and 1.3 of NI 43-101 and described in Section 6Paper Records Kept of Historic Reserve Estimates

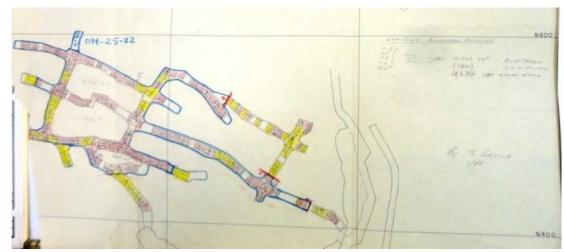
The Property hosted Historic Reserve Estimates throughout its existence as a function operating U.S. mining operation. Bunker Hill was model of efficiency and accuracy in minding engineering, surveying and production. Reserve Estimates were continually being corrected for depletion and reporting requirements.

14.2.1 REVIEW OF VERTICAL LONG SECTIONS

RDA preformed an exhaustive review the longitudinal sections and plan maps displaying the mined out working and historical stopes including the 1991 reserves. Stope names were compared to the paper reserve calculations. Stope block reserves were verified as being correct from what was shown on the longitudinal sections for each stope and the 1991 reserves statement as compiled in 1991.

14.2.2 HISTORIC RESERVE VOLUME CALCULATION METHODOLOGY

The 1991 Bunker Hill Mine Reserve resides in a secure filing cabinet drawer at the mine site. Reserves were calculated by the following methodology:



1. Produce a composite map of a completed stope floor. Assays collected from ore carts. Figure...

Figure 14-1Mineralization calculation for the 090-25-22 resource block.

- 2. Derive the areas of the cuts and any pillars using a planimeter. Rely on the grades to define and planimeter processable mineralization versus waste.
- 3. Deduct from the total volume (blue outline) the sill pillars.
- 4. Calculate the total stope area.




Figure 14-2 Calculation of tonnages

- 5. Divide the volume by S.G., Bunker used 11.3 tons per foot, or 950 tons per vertical foot.
- 6. Determine the proven, probable and possible reserves for the stope.
- 7. Determine the stope grade using the average of the assay map grades within the stope outline. This grade is entered on the reserve calculation sheet.

14.2.3 HISTORIC RESERVE GRADE COLLECTION

A detailed and well-established sampling program was utilized to gather samples was established at the mine. Though it may seem colloquial that Bunker produced the following pamphlet, see below, it must be emphasized that sampling was taken very seriously. The motor operators knew how to collect samples and understood that samples were not to be biased.




Figure 14-3 Excerpt from The Bunker Hill Company Stope Sampling Procedure

The care that was used at the operating mine was a model for sample collection at the time. During 2018 and 2019 a comprehensive digitization effort was initiate for the Project. Part of the digitization plan included extracting the X, Y, Z location of the production car assays for Newgard and Quill mine stopes. Figure 14.4 shows a snapshot of the sample locations throughout the Newgard Mine workings highlighting Zn grades.

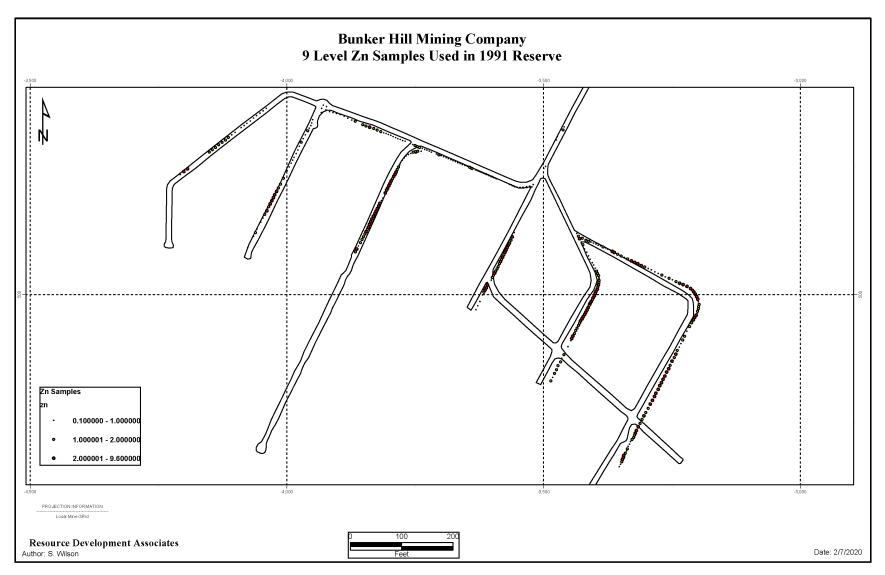


Figure 14-4. Block 090-25-80 Historic Zn Sample Locations. Note difference in orientations of workings compared to sample locations. Part of the digitization process will rectify and geofence all X, Y, Z data going forward.

14.2.4 HISTORIC RESERVES CLASSIFICATION

The Historic Reserves were categorized using categories other than those set out in NI 43-101. Reserves were categorized as Proven Reserves, Probable Reserves, Possible Reserves and Drill-Indicated Reserves. The main difference between the Historic Reserve classifications and NI 43-101 classifications is that NI 43-101 reserves are based on the conversion of resources to reserves. Historically, U.S. mining operations such as Bunker Hill never classified resources.

Proven Reserves. Mineralization is Proven when it has been so exposed by development that its existence as to tonnage and tenor is of a high degree of certainty. A block developed and sampled on two or more sides in which continuity is established to the satisfaction of the mine's technical staff will be considered proven. Similarly, a block developed and sampled on one side as by horizontal or vertical development through which continuity can be established, will be considered proven for a distance of 50 feet (15.25 m) from that development.

Probable Reserves. Mineralization is assigned to the Probable category when its continuity can be reasonably projected beyond the proven classification boundary. A Probable block extends between Proven blocks provided the distance between them does not exceed 100 feet (30.5 m). For a block developed on one side as by horizontal or vertical development and/or close spaced diamond drilling, the total of Proven and Probable mineralization will not exceed 100 feet (30.5 m) from the sampled side.

Possible Reserves. Mineralization is considered to be in the Possible category when its continuity can be reasonably expected to extend beyond the Probable boundary. A Possible block extends between Probable boundaries provided the distance between Probable Blocks does not exceed 200 feet (61 m). For a block developed on one side as by horizontal or vertical development and/or close spaced diamond drilling, the total of Proven, Probable and Possible will not exceed 200 feet (61 m) from the sampled development.

Additionally, a classification of Drill-Indicated Reserves was used and is described as follows.

14.2.5 DRILL INDICATED HISTORIC RESERVES CALCULATION

In addition to the Proven, Probable and Possible Historic Reserve calculations, a portion of the historic reserve is classified as "drill indicated" reserves. These reserves were calculated by the Chief Geologist R. L. Meyer and audited and verified by G.Z. Mosher of Cominco Engineering Services Ltd. The Historic Drill Indicated Reserves were estimated with the results from 25 drill holes on no greater than 80 -foot centers.

14.2.5.1 DRILLHOLE INTERCEPTS

Normally drill intercepts grading 6% combined Pb+Zn over a minimum eight-foot horizontal distance were combined foe an overall core interval average. Where intercepts fitting the criteria were separated from a wider combined interval, they were included, along with the intervening interval; even though that interval might be low grade or waste, as long as inclusion of the low-grade interval did not reduce the combined grade below 6%.

Fringing intervals as low as 4% combined Pb+Zn might be included to maintain a consistent mineralized interval.

14.2.5.2 AREAS OF INFLUENCE

Intercept limits (mineralized outlines) were connected from drillhole to drillhole. Area of influence was extended half way between holes. For the last outside holes, the ore outline was extended for half the length of the intercept in the hole. If a barren hole was present at a distance less than the normal extension, then the extension was limited to half the distance to the barren hole.

14.2.5.3 DATUM PLANES

At levels where holes were drilled horizontally, the datum became the average plane on which the holes were normally drilled. At the 14.5 level where holes were drilled down from the 14 level and up from the 15 level, intercept limits were projected to a plane half way between the levels at a northward dip of 65°, the average dip of the Quill mineral zone from 11 to 15 levels.

14.2.5.4 HISTORIC DRILL INDICATED RESERVE CALCULATION

Individual areas of influence were planimetered and then combined foe each datum plane. Grades were averaged by weighting against their areas of influence. Block averages were then calculated by combining total areas or tons per vertical foot of the upper and lower datum planes with their respective grades using the prismoidal formula.

14.2.5.5 BLOCK CONFIGURATION

Where no limiting information was available, a west-northwesterly plunge was assigned to mineralized blocks. This was in keeping with the general perception of some control of the Quill mineralized zone by elements of a fold whose hinge line plunges in that orientation.

14.3 RDA RECOMMENDED WORK PLAN TO VERIFY THE HISTORIC ESTIMATE AS CURRENT MINERAL RESOURCES

Upon first becoming involved with the Project, it was the opinion of the Author, Scott Wilson, that the Historic Reserve Estimates should be considered current Mineral Resources with the implementation of a verification program. The Company commenced a Phase 1 work program with expenditures totaling approximately US\$4.7 million. This included re-sampling stopes with the collection of 753 channel samples. A core drilling program was recommended in which 29 core drillholes were complete. The holes were targeted to intercept the historic stope blocks used for the 1991 Historic Reserve.

Based on RDA's independent recommendation a program was initiated to verify the 1991 Bunker Hill historic reserves as an NI 43-101 compliant inferred resource. Verification included the collection of 753 drift rib and back channel samples, totaling 1,150 meters (3,765 feet), taken from existing accessible open mining stopes, as well as 29 completed of 43 planned diamond drill holes totaling approximately 2,800 meters (9,200 feet) of drilling.

The grade estimation in this Technical Report was arrived at by verifying the estimation process as described above and comparing the results to the estimation of the historic reserves. Every individual block calculation was reviewed and verified by RDA resulting several mineralized blocks being excluded because historic estimate calculations could not be found and verified; the worksheets are missing. These calculated tons and grade have been removed from the estimated total Mineral Resource.

As Bunker continues to modernize and digitize the voluminous historic data set, tests and verifies mineralization through sampling and drilling programs, invests in further exploration, and continues to conduct care and maintenance activities at the mine, it is clear that at this time a 43-101 compliant resource based on historic reserves can be classified in accordance with CIM definition standards. RDA recommends that the historic reserves at Bunker Hill be classified as Inferred Mineral Resources.

14.4 MINERAL RESOURCE ESTIMATE

Mineral Resources for the Project are reported as lead silver ("PbAg") resources and zinc-silver ("ZnAg") resources. Mineralized material, meeting the reasonable prospects for eventual economic extraction, is assumed to be initially run through a mill. However subsequent processes would be required to extract metal based upon separate lead and zinc flotation processes. Mineral resources are estimated at a cutoff of 3.3% Pb and 3.3 % Zn. Silver is assumed to be a byproduct.

Project mineralization extends to great depths accessible by a complicated system of shafts to access levels and mine workings. Not all historic workings have been recorded on plan maps. The mine is flooded up to the 11 Level of the mine. Other than pumping water according to EPA requirements, and limited care and maintenance, access to the depths of the mine has not happened since 1989. For these reasons the mineral estimate for the Project are considered to be Inferred Mineral Resources pending RDA recommendation to modernize the mineral resource estimate including the use of geology in the estimation of Pb, Ag and Zn mineralization. Modernization in this context means a complete digital model using modern mineral estimation techniques.

Mineral Resources are not Mineral Reserves and do not have demonstrated economic viability. There is no certainty all or any part the Mineral Resources will be converted to Mineral Reserves.

PbAg Inferred Mineral Resource estimates are reported in Table 14-2. ZnAg Inferred Mineral Resources estimates are reported in Table 14-3. The total Inferred Mineral Resource estimate for Bunker Hill. Tonnages are rounded to reflect that these are estimated tonnages and grades. Totals may not add up due to rounding.

Mineral Body	Tons	Pb%	Ag Oz/Ton	Zn%
Jersey A	12,000	6.85	4.69	0.41
Jersey B	11,000	5.00	2.59	0.61
Henry	25,000	9.67	6.58	2.11
New Landers A	52,000	2.99	1.45	4.33
New Landers B	29,000	9.42	4.83	0.93
Atkins	27,000	14.23	6.94	0.86
Shea	117,000	5.36	3.91	2.73
Barr	2,000	13.70	5.30	0.80
Francis	83,000	6.04	3.03	1.93
Francis Footwall	330,000	8.91	4.08	1.49
Mac	88,000	7.60	3.39	1.04
J Vein	273,000	7.23	5.40	0.61
Total Inferred PbAg Resource	1,050,000	7.56	4.28	1.50

Table 14-2Bunker Hill Mine Inferred PbAg Mineral Resource

Table 14-3 Bunker Hill Mine Inferred ZnAg Mineral Resource

Mineral Body	Tons	Pb%	Ag Oz/Ton	Zn%
Newgard	2,298,000	1.48	0.70	3.64
Quill	3,054,000	1.81	0.90	6.31
Rosco	777,000	1.19	0.83	5.18
Orr	70,000	1.24	0.65	6.14
Brown	475,000	1.89	1.34	7.33
Roger	115,000	1.31	0.91	5.27
South Tallon	486,000	1.15	0.69	5.49
Tallon	283,000	1.77	1.21	5.37
Tony-Cate	110,000	1.93	1.02	5.72
Steve	134,000	2.14	1.26	10.59
Total Inferred ZnAg Resource	7,801,000	1.61	0.86	5.44

15 MINERAL RESERVES

There are no mineral reserves estimated for the Project.

16 MINING METHODS

17 RECOVERY METHODS

18 PROJECT INFRASTRUCTURE

19 MARKET STUDIES AND CONTRACTS

20 ENVIRNMENTAL STUDIES, PERMITTING AND SOCIAL OR COMMUNITY IMPACT

21 CAPITAL AND OPERATING COSTS

22 ECONOMIC ANLYSIS

23 ADJACENT PROPERTIES

Adjacent properties are properties in which the issuer does not have an interest, has a boundary that is proximate to the Property being reported upon and has similar geological characteristics to the Property being reported on. Figure 16.1 shows the adjacent properties contiguous to the Bunker Hill Property.



The mineralized veins of the Crescent Silver Project are located approximately 1.25 miles (2 km) east-southeast of the past-producing Bunker Hill Mine (Figure 23.2). Crescent Silver Project mineral tenure consists of 1,280 acres (518 ha) of patented mining claims and is contiguous with the Bunker Hill Property.

The following information on the Crescent Silver Project has been taken from the Crescent Silver LLC. website. The Resource Estimate shown in Table 23.1 was summarized from the 2013 NI 43-101 Technical Report and Preliminary Economic Assessment by Pennington and Hartley.

The qualified person has been unable to verify the information within the Crescent Silver technical report. The information is not necessarily indicative of the mineralization at Bunker which is the subject of this technical report.

The Crescent Silver Project (Pennington and Hartley 2013) currently contains four known major mineralized zones. The mineralized veins of the Crescent Silver Project are typical "Silver Belt" veins, and are composed of siderite, quartz, and various sulfides including pyrite, tetrahedrite, chalcopyrite, arsenopyrite and galena.

Vein	Resource	Tons (x 1,000)	Silver		Copper	
	Class		oz/ton	oz (x 1,000)	%	lb (x1,000)
Alhambra	Measured	8.2	18.4	150	0.32	52
	Indicated	101.4	15.5	1,568	0.24	485
	Measured · Indicated	+ 109.6	15.7	1,718	0.25	538
	Inferred	442.4	14.0	6,189	0.19	1,709
Jackson	Measured	2.8	19.6	54	0.87	48
	Indicated	1.4	18.8	26	0.80	22
	Measured · Indicated	+ 4.1	19.3	80	0.85	70
	Inferred	15.3	16.3	248	0.82	250
South	Measured	27.8	23.3	647	0.61	342
	Indicated	59.3	23.4	1,387	0.57	681
	Measured ·	+ 87.1	23.4	2,035	0.59	1,023
	Inferred	526.8	24.1	12,670	0.63	6,602
Total	Measured	38.7	22.0	851	0.57	443
	Indicated	162.1	18.4	2,981	0.37	1,189
	Measured ····································	+ 200.8	19.1	3,833	0.41	1,631
	Inferred	948.5	19.4	19,107	0.43	8,561

The reader is cautioned that the above information is not necessarily indicative of the mineralization on the Bunker Hill Property.

The past-producing Sunshine Mine is located approximately 4 km east-southeast of the Bunker Hill Property. The Sunshine Mine Project mineral tenure consists of 10,377 acres (4,200 ha) of patented and unpatented mining claims and is contiguous with the Bunker Hill Property.

The information presented here has been summarized from the NI 43-101 Technical Report, Resource Estimate and Preliminary Economic Assessment prepared for Sunshine Silver Mines Corporation by TetraTech and MTB (Bryan et al. 2014). The data contained in the technical report and website has not been originally sourced or verified by RDA.

Resource	Tons Diluted		Ag Contained	Cu %	Pb %	Zn %
Class		Ag Grade Diluted	Ounces			
		(g/t)				
Measured	1,120,000	843	30,300,000	-	-	-
Indicated	1,870,000	752	45,200,000	-	-	-
Measured + ndicated	2,980,000	786	75,500,000	-	-	-
Inferred	8,170,000	842	221,300,000	0.22	0.35	0.02

24 OTHER RELEVANT DATA AND INFORMATION

The Author knows of no other relevant data and information that would make the report understandable and not misleading.

25 INTERPRETATIONS AND CONCLUSIONS

The Bunker Hill Mine is one of the most historic base metal and silver mines in American history. Initial discovery and development of the property began in 1885, and from that time until the mine closed in 1981 it produced over 35.8 M tons (32.5 M tonnes) of mineralization at an average mined grade of 8.76% lead, 4.52 ounces per ton (155 g/t) silver, and 3.67% zinc. The acquisition of the Bunker Hill Mine Project includes existing infrastructure at Milo Gulch, and the majority of machinery and buildings at the Kellogg Tunnel portal level as well as all equipment and infrastructure anywhere underground at the Bunker Hill Mine Complex.

The mineralization of the Coeur d'Alene district consists of veins with variable proportions of sphalerite, galena, argentiferous tetrahedrite in either a quartz or siderite gangue. Most silver production has come from the mineral belt south of the Osburn Fault, the western part of which includes the Bunker Hill Mine and is known as the Silver Belt. The deposits are numerous and relatively large with strike lengths up to 984 ft (300 m) with dip lengths of over 3,280 ft (1,000 m). Wall rock alteration associated with veining consists of changes in carbonate mineralogy plus sulfidation and silicification. Pyritization of wall rocks is locally strong. Bleached halos resulting from destruction of hematite by hydrothermal fluids are also characteristic. The mineralization is partly oxidized to a depth of approximately 1,968 ft (600 m).

The Bunker Hill Mine comprises multiple zones of mineralization. Most production has come from structurally controlled zones along the northwest striking and southwest dipping Cate Fault, a splay structure of the Osburn Fault. Mineralization is primarily hosted by quartzites and siltites of the Revett and St. Regis Formations of the Ravalli Group. Mineralization occurs in veins in the footwall rocks of the Cate Fault, and from veins and stratabound mineralization in the hanging wall of the Cate Fault.

RDA is of the opinion that the production of over 160 million ounces of silver should be investigated with vigorous exploration programs. While base metals are a very important component of the Project, the recent selling prices of silver demand attention. The confirmation drilling program identified intercepts of 10 to 20 ounces per ton of sliver. The J vein and Francis stopes hosted high grade silver mineralization. The near surface historic Caledonia and Sierra Nevada Mines were bonanza grade silver producers in the past. These and other known occurrences of silver must be followed up upon to determine if economic silver occurrences exist on the Bunker Hill Property land package.

Drilling and sampling programs confirmed the mineral resources for the project. These factors resulted in a portion of the historic reserve estimate being considered a current mineral resource estimate.

This Technical Report is based on all available technical and scientific data available as of September 29, 2020. Mineral Resources are considered by the QP to meet the reasonable prospects of eventual economic extraction due two main factors; 1) cutoff grades are based on scientific data and assumptions related to the project and 2) Mineral Resources are estimated only within blocks of mineralization that have been accessible in the past by mining operations as well as by using generally accepted mining and processing costs that are similar to many projects in Idaho.

The exploration and development of mineral properties involves risk. There can be no assurance that the exploration program discussed in this Technical Report will result additional Mineral Resource Estimates. Numerous factors such as commodity price fluctuations, property tenure, environmental and permitting issues, metallurgical and geotechnical considerations may have a material impact on the Bunker Hill Project.

Exploration programs should focus on the definition of silver resources. Silver resources that have the reasonable prospects of eventual economic extraction have been identified in within the current mineral resource estimate. Significant silver mineralization encountered through exploration and past production suggests that these zones should be given as much weight as past Pb and Zn exploration and resource definition programs.

There is sparse information available on the metallurgical characteristic of mineralization at the project. Obviously, historic production from two smelters suggests that metallurgy was understood or even assumed. Modern projects must understand metallurgy in order to begin the process of economic evaluations for the project. Metallurgical samples need to be collected for bluebird mineralization and quartz-galena mineralization as a starting point.

Digitization of nearly 100 years of paper maps is in progress and should be completed. In addition to unlocking the understanding of the geometry of the mineral deposit much of the information describes the mined-out portion of the Project. This will be critical for future mineral resource estimates as mined out voids need to be accounted for.

Compile the mineral resource from paper calculation into modern general mining packages such as Vulcan. The Company should demonstrate that mineral resources can be estimated using geology, variography, drilling and composite statistics and other generally accepted modern mineral estimation methodologies.

Activity		
Drilling Program focusing on Silver (includes labor and assaying)	\$2.10M	
Metallurgical definition characteristics of Bluebird and Quartz-Galena Mineralization	\$0.20M	
Digital compilation of historical information	\$0.75M	
Environmental Studies as part of care and maintenance	\$0.80M	
Rehabilitation and Infrastructure Improvements in Support of Drilling	\$1.30M	
Total	\$5.15M	

Table 26-1 Proposed Work Program to Advance Bunker Hill

RDA has not recommended successive phases of work for the advancement of the Project.

27 REFERENCES

Farmin, J., 1977. Geologic Research Progress Summary and 1977 Exploration Plans, Bunker Hill Mining internal memo.

Herndon, Stephen D., "Diagenesis and metamorphism in the Revett quartzite (Middle Proterozoic Belt) Idaho and Montana" (1983). Graduate Student Theses, Dissertations, & Professional Papers. 7510.

Hobbs, S. W., A. B. Griggs, R. E. Wallace, and A. B. Campbell, 1965, Geology of the Coeur d'Alene district, Shoshone Co., Idaho: U.S. Geological Survey Professional Paper 478, 139 p.

Idaho Geologic Survey, 2002. Geologic Map of Shoshone County, Open-File Publication. https://www.idahogeology.org/webmap.

Juras, D. S., 1977, Structural Geology of Bunker Hill Mine: Private report for the Bunker Hill Company, 111 p.

Juras, D. and Duff, J., 2020. Geology and Ore Controls at the Bunker Hill Mine, Coeur d'Alene District, Idaho: Private report for the Bunker Hill Company.

Leach, D.L., Hofstra, A.H., Church, S.E., Snee, L.W., Vaughn, R.B., and Zartman, R.E., 1998, Evidence for Proterozoic and Late Cretaceous-Early Tertiary ore-forming events in the Coeur d'Alene district, Idaho and Montana: Economic Geology, v. 93, p. 347-359.

Lydon, J.W., 2007, Geology and metallogeny of the Belt-Purcell Basin, in Goodfellow, W.D., ed., Mineral Deposits of Canada: A Synthesis of Major Deposit Types, District Metallogeny, the Evolution of Geological Provinces, and Exploration Methods: Geological Association of Canada, Mineral Deposits Division, Special Publication No. 5, p. 581-607.

Meyer, R. L. and Springer, D., 1985, Proposal to Explore and Mine the Bunker Hill Property, Shoshone County, Idaho, Private report for Bunker Limited Partnership.

White, B. G., 1976, Revett stratigraphy of the Bunker Hill mine and vicinity: Private report prepared for The Bunker Hill Co., Dec. 31, 1976, 46 p., 4 plates.

White, B.G., 1994, Shear zone hosted ore deposits of the Coeur d'Alene mining district, Idaho, USA: Geological Society of America Abstracts with Program, v. 26, no.7, p.21.

White, B. G., and D. S. Juras, 1976, Surface geological map, and cross Sections of the Bunker Hill property: Private report for The Bunker Hill Co., December. 1976.

White, B., 2015. "New Concepts for the Exploration of the Bunker Hill Mine: 2015": Private Report for New Bunker Hill Mining Company.